

FISCAL YEAR 2024

Contents

Soil and Water Summary	iii, iv
Missouri Envirothon	V
Continuing Missouri Voter Approved Legacy of Soil and Water Conservation	1
Pairing Cost-share Funding with State-of-the-Art Monitoring at Mozingo Lake	2

Districts

	_		
Adair	3	Franklin	24
Andrew	4	Gasconade	25
Atchison	5	Gentry	26
Audrain	5	Greene	26
Barry	6	Grundy	27
Barton	6	Harrison	28
Bates	7	Henry	29
Benton	8	Hickory	29
Bollinger	9	Holt	30
Boone	9	Howard	30
Buchanan	10	Howell	31
Butler	11	Iron	32
Caldwell	11	Jackson	32
Callaway	12	Jasper	33
Camden	12	Jefferson	33
Cape Girardeau	13	Johnson	34
Carroll	14	Knox	34
Carter	14	Laclede	35
Cass	15	Lafayette	35
Cedar	15	Lawrence	36
Chariton	16	Lewis	36
Christian	17	Lincoln	37
Clark	18	Linn	37
Clay	18	Livingston	38
Clinton	19	Macon	39
Cole	19	Madison	39
Cooper	20	Maries	40
Crawford	20	Marion	40
Dade	21	McDonald	41
Dallas	21	Mercer	41
Daviess	22	Miller	42
Dekalb	22	Mississippi	42
Dent	23	Moniteau	43
Douglas	23	Monroe	43
Dunklin	24	Montgomery	44



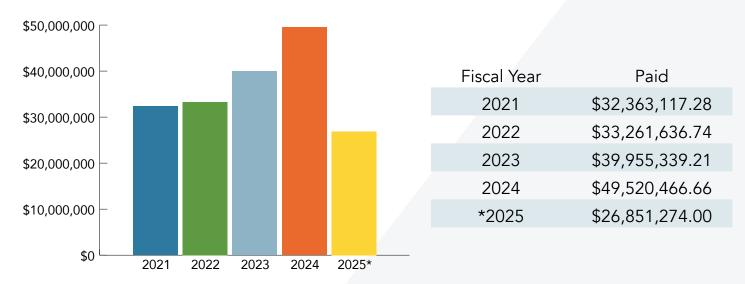
Contents Districts

Morgan	44	Schuyler	58
New Madrid	45	Scotland	58
Newton	45	Scott	59
Nodaway	46	Shannon	59
Oregon	47	Shelby	60
Osage	48	St. Charles	61
Ozark	49	St. Clair	62
Pemiscot	49	St. Francois	62
Perry	50	St. Louis	63
Pettis	51	Ste. Genevieve	63
Phelps	52	Stoddard	64
Pike [']	52	Stone	64
Platte	53	Sullivan	65
Polk	53	Taney	65
Pulaski	54	Texas	66
Putnam	54	Vernon	66
Ralls	55	Warren	67
Randolph	55	Washington	67
Ray	56	Wayne	68
Reynolds	56	Webster	68
Ripley	57	Worth	69
Saline	57	Wright	69



Soil and Water District Fiscal Year 2024 Summary

The Missouri Department of Natural Resources Soil and Water Conservation Program administers the policies and general programs developed by the Soil and Water Districts Commission to assist cooperators with soil and water conservation efforts on their farms by providing partial reimbursement through a voluntary cost-share program. Each of Missouri's 114 counties houses a soil and water conservation district that assist cooperators in implementing the practices. The cost-share program is broken into seven resource concerns: grazing management, irrigation management, woodland erosion, pest and nutrient management, animal waste management, sensitive areas, and sheet and rill/gully erosion. There are 54 individual conservation practices available under those resource concerns. These practices provide many benefits to soil and water conservation efforts of the state by improving water quality through reducing sedimentation in rivers and streams, and retaining valuable topsoil by reducing soil erosion, protecting groundwater from nutrient loss and pollutants and properly recycling animal waste for use on agricultural land.



^{*}Paid as of 04/18/2025

In the 1930s, as the Dust Bowl swept across the nation, relocating an estimated 300 million tons of soil, Americans realized the devastating effects of soil erosion. Legislation began to take shape to better manage and conserve the nation's soil. Recognizing Missouri's high erosion rates more than 80 years ago, Harrison County formed the first soil and water district, setting the stage for the soil and water conservation movement in Missouri.


In 1986, the Soil and Water Conservation Program implemented the one-tenth-of-one-percent Parks, Soils and Water Sales Tax, which has been voter-approved for more than 30 years. Up for renewal in 2026, the one-tenth-of-one percent tax is split equally between the Soil and Water Conservation Program and Missouri State Parks. Voters have the opportunity to vote on the tax every ten years. In the 2016 election, the tax renewal was approved by over 80 percent of voters, and passed in all 114 counties in the state. The tax is the main funding source for the program. The tax supports the cost-share program and the operational costs of the SWCP and districts.

The Missouri General Assembly approved an increase to the Soil and Water Conservation Program's Fiscal Year 2024 cost-share appropriation from \$40 Million to \$50 Million in order to further assist Missouri landowners. In FY24, the SWCP paid 7,460 contracts covering more than 361,188 acres and saving more than one million tons of sediment and attached nutrients from leaving the field.



Fiscal Year 2024 Resource Concern Utilization





Sensitive Areas

Irrigation Management

Grazing Management

Sheet and Rill/Gully Erosion

In addition to the normal cost-share assistance, the Soil and Water Districts Commission has identified a couple of targeted watersheds to increase assistance. The first is the Mozingo Lake project located in Nodaway County for conservation practices to improve the water quality of the sole drinking water source for the county. The second is focused on smaller watersheds within the Lower Grand Watershed in Putnam and Sullivan counties with emphasis on practices typically not implemented that will further address the sediment issue in the watershed.

Resource Concern	Amount Paid per Resource
Animal Waste	\$2,267,556.38
Grazing Management	\$5,316,036.72
Irrigation Management	\$2,965,948.54
Nutrient & Pest Management	\$242,335.10
Sensitive Areas	\$2,868,678.01
Sheet & Rill/Gully Erosion	\$35,064,823.47
Woodland Erosion	\$709,584.15
ACT Drought Now	\$7,200
Mozingo Lake Watershed	\$78,304.29
TOTAL	\$49,520,466.66



Missouri Envirothon

Soil and water districts have been long-time supporters of the Missouri Envirothon, encouraging students to enhance their knowledge about the environment and Missouri's natural resources. The state of Missouri is divided into seven regions, and each region holds a competition in either the fall or the spring to select the regional winners. Regional winners advance to the state competition held in the spring, and the state winner advances to the national competition held in summer.

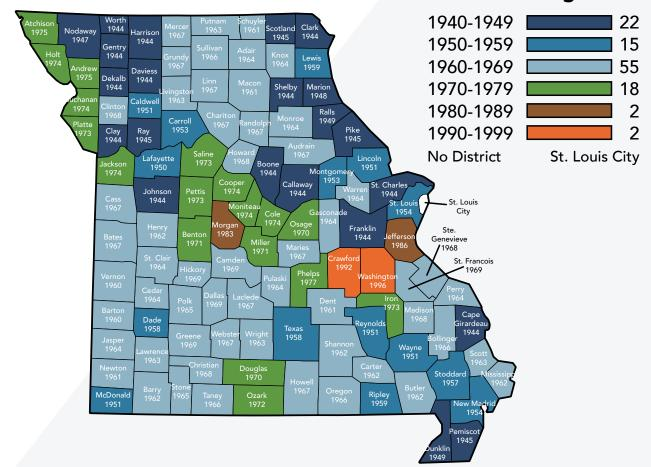
Teams of five high school students in grades 9-12 from around the state are asked to demonstrate their skills in the following categories: Aquatics, Forestry, Soils, Wild Life or Current Issue, in addition to an oral presentation topic provided by the NCF-Envirothon.

The State Envirothon Committee would like to thank all regional and state volunteers. Without the support of district sponsors and volunteers, this event would not be possible. The 2024 State Envirothon was held May 1, 2024, at Lincoln University's Carver Farms. Fourteen teams competed, with Rockwood Summit in St. Louis earning the top spot. Rockwood Summit represented Missouri at the national competition in Geneva, New York In July 2024.



Rockwood Summit High School

Missouri Soil and Water Conservation Districts - Year Organized





Continuing Missouri Voter Approved Legacy of Soil and Water Conservation

In 1984, Missouri implemented the one-tenth-of-one-percent Parks, Soils and Water Sales Tax as a constitutional amendment with a sunset clause. Citizens also approved the tax in 1988, 1996, 2006, and 2016. Since 1984, the state cost-share program has assisted landowners in keeping over 190 million tons of soil from eroding into waterways.

The General Assembly's approval to increase the Soil and Water Conservation Program's appropriation authority several times has been crucial to the soil conservation efforts in Missouri. In 2014, the cost-share appropriation was \$27.7M with additional increases in 2015, 2016, 2017 and 2024 to the current cost-share appropriation of \$50M annually. The cost-share program is delivered through 114 local soil and water conservation districts with technical support from the Natural Resources Conservation Service and other partners. The cost-share program offers 54 different practices across seven resource concerns.

Since 2014, cost-share has excluded 424 miles of streams from livestock access, stabilized 10 miles of streambanks, constructed 6,687 miles of terraces, planted 1.4 million acres in cover crops, and converted 1,422 acres of cropland into field borders and filter strips.

Based on the modeling efforts happening in the SWCP, nitrogen loss reductions from these applied best management practices may be up to: 5.22 lbs/a for cover crops, 3.5 lbs/a for terraces, 6.1 lbs/a for field borders, and 5.85 lbs/a for stream exclusions. In addition, phosphorus savings range from .69 to 1.38 lbs/a for the same practices. With millions of total acres served, these modest savings add up.



Pairing Cost-share Funding with State-of-the-Art Monitoring at Mozingo Lake

In addition to regular cost-share provided to each of the 114 soil and water conservation districts in Missouri, the Soil and Water Districts Commission has targeted several special project areas of concern with extra funding for best management practices. One example is the Mozingo Lake project located in Nodaway County. Mozingo Lake is the city of Maryville's sole drinking water source and has a history of sedimentation and producing harmful algae blooms. This reservoir also serves many surrounding rural communities for a total of 30,000 people relying on it for drinking water and recreational opportunities. Since 2020, the commission has approved a total of \$448,880 for cost-share practices in the Mozingo watershed. So far, best management practices that address sedimentation and nutrient loss have been applied on more than 2,000 acres within the 13,064 acre watershed

Thanks to a partnership with the United States Geological Survey, a state-of-the-art continuous water quality and stream flow monitoring system was installed into one of the tributaries to Mozingo watershed in 2021. This system measures turbidity, temperature, dissolved oxygen and nitrite levels of the incoming water at 15-60 minute intervals. The data will help establish a quality baseline for the water coming into Mozingo Lake. Another water quality monitor is located at one of the drinking water intake sites. As more best management practices are implemented on the surrounding farmland, the Soil and Water Conservation Program hopes to document the improvements in water quality.



round prioto courtesy of the Nodaway County son and water District with visible in the background

ADAIR

Number of Staff:

2

Board Members

THOMAS DAUGHERTY | TREASURER PATRICK MCCARTY | MEM

MICHAEL O'BRIEN | CHAIR

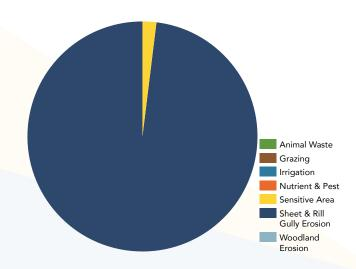
JENNIFER SCHUTTER | SEC

JACK THOMAS I VC

County District Contact

2410 S. Franklin Street Kirksville, MO 63501 660-665-3274





\$ 6,661.76

\$ 312,716.97

\$ 319,378.73

Sensitive Areas

Total Cost Share

Sheet & Rill Gully Erosion



The Streambank Stabilization or C650 practice is offered under the Sensitive Area Resource concern. This practice protects the streambank from accelerated erosion, providing streambank vegetation and improving water quality.



ANDREW

Number of Staff:

3

Board Members

JIM BLEDSOE | MEM JIM HUMPHREY | SEC

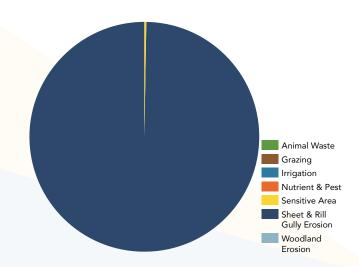
JEFF LANCE | VC STEVE OLIVER | TREASURER

RON WILLIS I CHAIR

County District Contact

105 Highway 71 West Savannah, MO 64485-1267 816-324-4915





\$ 2,400.00

\$ 446,972.11

\$ 449,372.11

Sensitive Areas

Total Cost Share

Sheet & Rill Gully Erosion

Andrew County Soil and Water Conservation District hosts Conservation Kids Day at Ford Farm in Savannah. We invite all 4th grade students in the area. We have seven to eight schools with 250 to 300 students in attendance. The students are rotated through five stations. Natural Resources Conservation Service and Missouri Department Conservation along with local FFA members volunteer to do a short presentation. These stations are soil pit, poster contest/soil health, aquatics, wildlife and forestry. The students spend 20 minutes in each station. The soil pit station presents soil texture and horizons, and explains how soils develop. It also uses a rainfall simulator to show how soils erode if not covered. At the poster contest/soil health station they go over dos and don'ts on the poster, and how rain affects tilled and no till soils. At the aquatics station students learn about healthy aquatic environments. Animals from our district and their pelts are on display at the wildlife station. The forestry station explains tree density and species found in our district. We accept submissions from the county's schools for the poster contest. The contest starts locally with the potential of one poster advancing to the state level where it could be selected for the national contest. First place winners from each class receive a trophy, then all the first place winners from the county are combined and voted on for first, second and third place. Those winners receive a cash prize.





ATCHISON

Number of Staff:

3

Sheet & Rill Gully Erosion

\$ 1,132,889.75

Total Cost Share

Sensitive Areas

Total Cost Share

Sheet & Rill Gully Erosion

\$ 1,132,889.75

\$ 14,091.29

\$ 851,850.82

\$ 865,942.11

Board Members

JIM CRAWFORD | SEC

BILL HEITMAN | CHAIR

MIKE ROLF | MEM

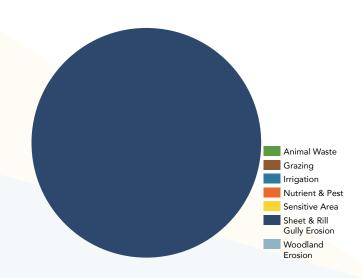
BOBBY VETTE | VC

CLAY VOGLER | TREASURER

County District Contact

302 East Highway 136 Rock Port, MO 64482 660-744-6201





AUDRAIN

Number of Staff:

Board Members

ANDREW CAUTHORN | MEM

KEITH DEIMEKE | TREASURER

DENNIS ISGRIG | CHAIR

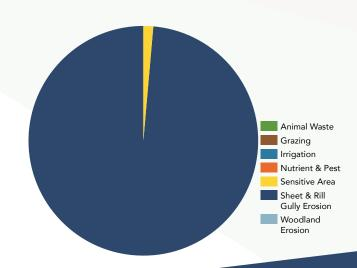
BETH SCHNITKER | VC

MARY SOBBA | SEC

County District Contact

4619 South Clark Street Mexico, MO 65265 573-581-5927







BARRY

Number of Staff: 3

Board Members

REAGAN BLUEL | SEC DR. VOYD BROWN | CHAIR

MIKE HENBEST | VC STEVEN MATTINGLY | MEM

Grazing Management \$73,950.46

Sensitive Areas \$17,655.58

Sheet & Rill Gully Erosion \$32,199.12

Woodland Erosion \$23,363.93

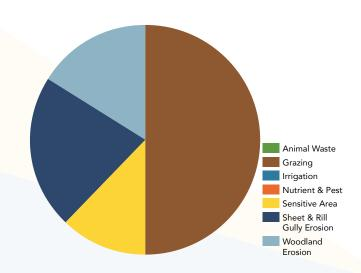
Total Cost Share \$147,169.09

TERRELL VARNER | TREASURER

County District Contact

3202 County Farm Rd. Suite B Cassville, MO 65625 417-847-2862





BARTON

Number of Staff: 2

Board Members

CANDY ASBELL | TREASURER CALVIN BROUS | CHAIR

MICAH DOUBLEDEE | SEC CHAD MCCULLOCH

Grazing Management \$ 49,898.96

Sensitive Areas \$ 2,400.00

Sheet & Rill Gully Erosion \$ 582,971.49

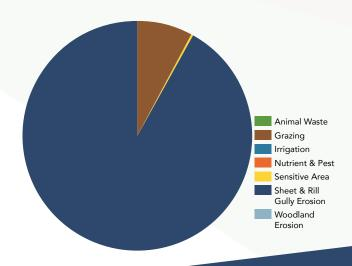
Total Cost Share \$ 635,270.45

JOE MEADOWS | VC

County District Contact

701 E. 12th Street Lamar, MO 64759-2143 417-682-3571







2

Sheet & Rill Gully Erosion

\$ 104,144.39

Total Cost Share

\$ 104,144.39

Board Members

RAMON ARANCIBIA | SEC

MIKE RAPP | CHAIR

TYLER REINKE | TREASURER

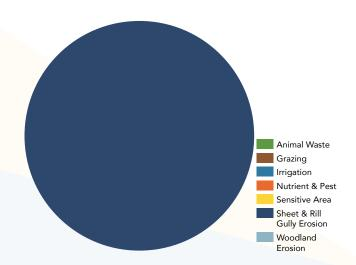
DAVID THURMAN | MEM

DAVID YARICK | VC

County District Contact

625 West Nursery Box B Butler, MO 64730-1943 660-679-6124





The Permanent Vegetative Cover Establishment/Improvement are practices offered under the sheet and rill/gully erosion resource concern, which reduces soil erosion and improves water quality.





BENTON

Number of Staff:

2

Board Members

AMIE BRESHEARS | SEC JOE FITZPATRICK | MEM

DWAYNE HOLMES | VC JOE RESER | TREASURER

Grazing Management \$ 38,339.38

Sensitive Areas \$ 31,533.89

Sheet & Rill Gully Erosion \$ 18,484.85

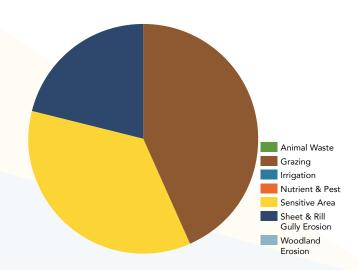
Total Cost Share \$ 88,358.12

CHESTER SCHLESSELMAN | CHAIR

County District Contact

535 North Highway 65 Lincoln, MO 65338 660-547-2353





Benton County SWCD Coloring Picture and Poster Contest

The Benton County Soil and Water Conservation District's Coloring and Poster Contest awards ceremony was held Oct. 24, 2024, at Lincoln High School. Prize money and goody bags were presented to the winners and special goody bags were presented to the honorable mention nominees. There were 769 entries this year and they were a tough group to judge. We had 57 out of 80 winners attend to receive their awards that evening, with about 250 total in attendance. This year's theme, "May the Forest Be With You Always," let the poster creators use the play on words from the Star Wars movie in the forest setting. Sponsors for the event included: Benton County SWCD, Warsaw Leathernecks Marine Corps League, Equity Bank of Warsaw, Sonic of Warsaw, U.S. Army Corps of Engineers, DQ Grill & Chill and Steak 'n Shake, Hilltop BBQ—Warsaw, Beth's Osage Mini Mart—Warsaw, Calgaro's Pizzaria—Cole Camp, AJ's Dairy Bar—Cole Camp, and Estes Drive In— Lincoln. We thank each of them for their support of our efforts and conservation education.





BOLLINGER

Number of Staff:

Board Members

DONNA AUFDENBERG | SEC TYLER BRUNE | VC

TAMMY PETERS | CHAIR

LANCE VANGENNIP | TREASURER

Grazing Management \$ 36,096.55

Irrigation \$ 357,876.57

Sheet & Rill Gully Erosion \$ 235,704.10

Woodland Erosion \$ 8,152.92

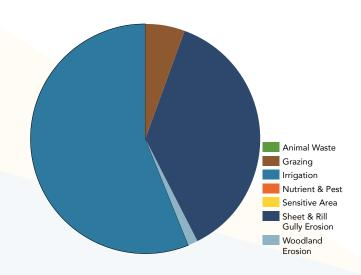
Total Cost Share \$ 637,830.14

TYLER WELKER | MEM

County District Contact

P.O. Box 199 406 East Main Marble Hill, MO 63764 573-238-2028





BOONE

Number of Staff:

2

Board Members

JAMES E BULLARD | TREASURER

JEFF DESHON | CHAIR

CHARLES HOLLAND | SEC

GARY MOORE | MEM

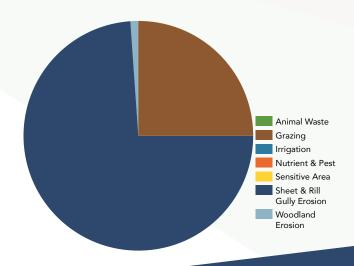
Total Cost Share	\$ 195,924.57
Woodland Erosion	\$ 2,120.59
Sheet & Rill Gully Erosion	\$ 144,584.88
Grazing Management	\$ 49,219.10

CARTER WARD | MEM

County District Contact

601 Business Loop 70 W Columbia, MO 65203 573-875-5540







Number of Staff:

Sheet & Rill Gully Erosion \$ 251,355.36

ф об4 об5 о7

Total Cost Share

\$ 251,355.36

Board Members

WAYNE FLANARY | SEC

ADAM FORD | MEM

DOUG HICKMAN | VC

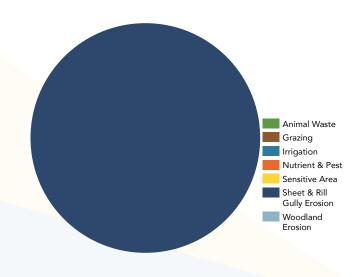
GARY WALLER | CHAIR

STEVE WHITE | TREASURER

County District Contact

3915 Oakland Ave., Ste 102 St. Joseph, MO 64506-4920 816-364-3927





In connection with the 2024 board election, Buchanan County SWCD held an outreach and appreciation event for cooperators, contractors and associated agriculture businesses. BCSWCD provided breakfast and gave out door prizes from sponsors throughout the event, hosted at the USDA building on Oakland Avenue in St. Joseph, Missouri.

Those who attended enjoyed breakfast casserole, biscuits and gravy, and pastries. Throughout the morning, attendees mingled with staff from Buchanan County SWCD, NRCS, and Farm Service Agency, and learned about programs while networking. Buchanan County SDWC hopes to make this an annual event.





BUTLER

Number of Staff:

2

Board Members

ZANE CLARK | CHAIR MATT STACY | VC

JORDAN THOMAS | MEM JE

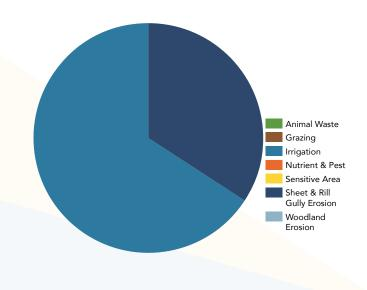
JENNIFER WILLIAMS | SEC

BRIAN YARBRO | TREASURER

County District Contact

4327 Highway 67N Poplar Bluff, MO 63901-8719 573-785-6160





Sheet & Rill Gully Erosion

Irrigation

Total Cost Share

\$ 249,339.29 \$ 477,660.17

\$ 726,999.46

CALDWELL

Number of Staff:

Board Members

DEAN HOUGHTON | TREASURER MIKE KLE

MIKE KLEEMAN | CHAIR

ERIC POLLARD | MEM VACANT | SEC

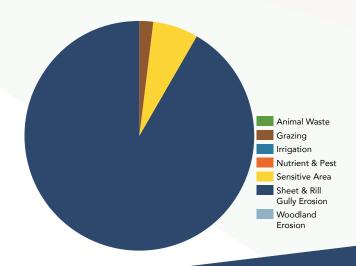
Grazing Management	\$ 19,647.00
Sensitive Areas	\$ 59,421.78
Sheet & Rill Gully Erosion	\$ 860,140.50
Total Cost Share	\$ 939,209.28

VACANT | VC

County District Contact

23 West Main Street Kingston, MO 64650 816-586-2061







CALLAWAY

Number of Staff:

Board Members

RICK LINDEMANN | TREASURER NOLAND BARTLEY | MEM

AMANDA RAITHEL | MEM

MARK SMART | CHAIR

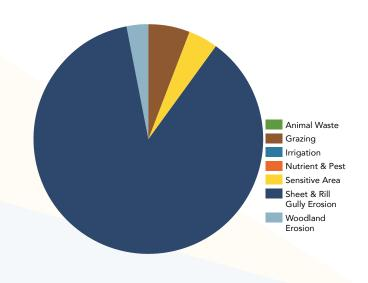
Total Cost Share	\$ 113,486.89
Woodland Erosion	\$ 3,298.93
Sheet & Rill Gully Erosion	\$ 98,616.53
Sensitive Areas	\$ 4,903.35
Grazing Management	\$ 6,668.08

SEC

County District Contact

4549 State Road H Fulton, MO 65251-5465 573-592-1400





CAMDEN

Number of Staff:

Board Members

2

EARNEST CALVERT | CHAIR **CONNIE LUTTRELL** | TREASURER

JOHN WOLFE | VC JOSEPH MOULDER | SEC

VACANT | MEM

Grazing Management \$ 38,932.20 **Nutrient & Pest** \$ 3,728.00

Sensitive Areas \$ 22,796.10

Sheet & Rill Gully Erosion \$ 60,068.66

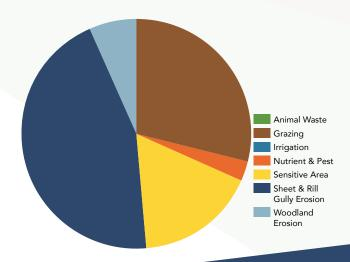
Woodland Erosion \$ 8,643.63

Total Cost Share \$ 134,168.59

County District Contact

275 Old South Hwy 5 Camdenton, MO 65020 573-346-5125







CAPE GIRARDEAU

Number of Staff:

Board Members

GARY BOCK | CHAIR KEITH EFTINK | VC

SUSAN JAHN | TREASURER

ANTHONY OHMES | SEC

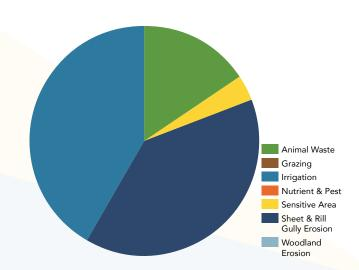
Animal Waste	\$ 150,863.92
Sensitive Areas	\$ 35,311.79
Sheet & Rill Gully Erosion	\$ 379,334.56
Irrigation	\$ 402,281.22
Total Cost Share	\$ 967,791.49

KENNY SPOOLER | MEM

County District Contact

480 W. Jackson Trail Jackson, MO 63755-2665 573-243-1467





Cape Girardeau SWCD has seen some significant changes in the last couple of fiscal years that are worthy of recognizing. In FY22, the district paid out \$277,039 and in FY23, the district was able to pay out more than double the amount of cost share at \$512,552. The district was just shy of \$1 million in cost share for FY24.

"There's no denying that the increased workload is intense. We have found that staying organized and in clear communication is of the utmost importance," said Hannah Doolen, district technician.

There are several things the district attributes to the increased amount of cost-share spent. Having consistent, full time staff has been a large help, in addition to assistance from partner organizations.

"Collaboration with NRCS, MDC, and Quail Forever employees who have expertise in particular resource concerns has helped expand the practices we could engage in to benefit our landowners," said Doolen "Our county has the potential to utilize almost all the cost-share practices available but it is difficult to become an expert in all of them."

Cross-training is one of the tools the district uses to bolster its success. Cross-training allows the district staff to assist each other and keep things running smoothly if one of the staff members is unavailable.

The district is also very involved with the community, hosting the Cape Girardeau County Women in Ag event, annual public meeting and a Grazing Management and Native Warm Season Grass Pasture Tour in partnership with NRCS and MDC.



CARROLL

Number of Staff:

3

Board Members

WILLIAM BRUNSCHER | TREASURER | CLINT BURNSIDE | CHAIR

DENNIS HENSIEK | MEM

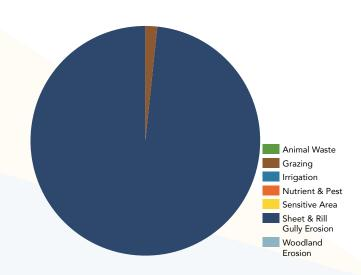
KATHI MECHAM | SEC

KEITH STARK | VC

County District Contact

1405 Highway 65 North, Suite C Carrollton, MO 64633-9772 660-542-3361





Grazing Management

Total Cost Share

Sheet & Rill Gully Erosion

\$ 16,451.17

\$ 952.942.14

\$ 969,393.31

CARTER

Number of Staff: 2

Board Members

JO ELLEN CARTER | VC

ALLEN GIBBS | CHAIR

ALBERT PENNINGTON | TREASURER

JENNIFER WILLIAMS | SEC

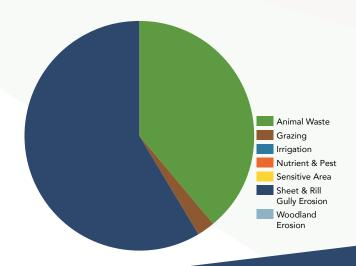
Total Cost Share	\$ 132,917.80
Sheet & Rill Gully Erosion	\$ 77,636.76
Grazing Management	\$ 3,547.54
Animal Waste	\$ 51,733.50

VACANT

County District Contact

P.O. Box 154 3 E. Cleveland Ave., Suite A Ellsinore, MO 63937 573-322-0233







CASS

Number of Staff:

Board Members

GLENN E COLEMAN | TREASURER DAVID HOFFMAN | SEC

TOM LAMPE | VC

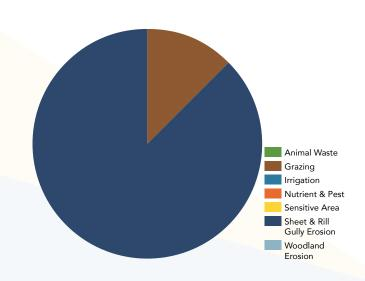
ROBERT (BOB) D POISAL | MEM

KEVIN REED | CHAIR

County District Contact

1000 W. Wall St. Harrisonville, MO 64701-1629 816-884-3391





Grazing Management

Total Cost Share

Sheet & Rill Gully Erosion

\$ 23,622.46

\$ 162,492.05

\$ 186,114.51

CEDAR

Number of Staff:

Board Members

DONALD BERRY | TREASURER

RICK CHISM | VC

PATRICK DAVIS | SEC

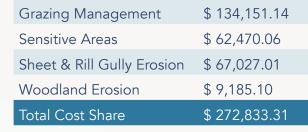
DEAN PATE | CHAIR

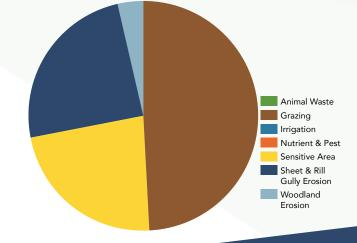
CHRIS TAYLOR | MEM

County District Contact

208 West Street Stockton, MO 65785 417-276-3388









CHARITON

Number of Staff:

2

Board Members

MICHAEL MAUZEY | MEM TRAVIS MCNEALL | TREASURER

TRACIE MOORE | SEC

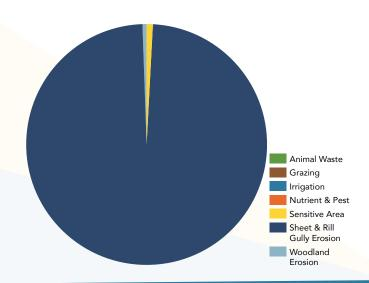
KENNETH REICHERT | CHAIR

ALVIN WEIMER | VC

County District Contact

104 South JFK Keytesville, MO 65261-1149 660-288-3574





\$ 11,150.89

\$ 4,298.21

\$ 1,018,285.57

\$ 1,033,734.67

Sensitive Areas

Woodland Erosion

Total Cost Share

Sheet & Rill Gully Erosion



Kenneth Reichert, the Chariton County Soil and Water District Chair, overlooks his crop field where cover crops were utilized to improve soil health, while slowing soil erosion and improving water quality.



CHRISTIAN

Number of Staff:

2

Board Members

AMY FORGEY | MEM JOSH GOLDEN | TREASURER

BROCK MOONEYHAM | VC

JAMES RANTZ | CHAIR

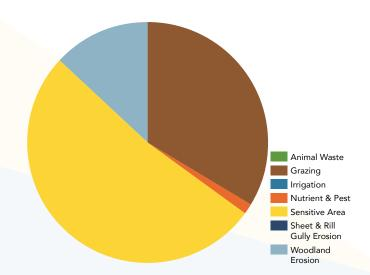
Total Cost Share	\$ 186,301.85
Woodland Erosion	\$ 23,913.41
Sensitive Areas	\$ 96,848.70
Nutrient & Pest	\$ 2,870.50
Grazing Management	\$ 62,669.24

VACANT | SEC

County District Contact

1786 S 16th Ave., Suite 102 Ozark, MO 65721 417-581-2719





Christian County SWCD has several notable achievements, but the one they are most proud of is the perseverance and quality customer service they provided in a multi-year streambank stabilization project they were able to pay out in FY24. This project showed that sometimes it takes a while to build relationships and create solutions for landowners but in the end it creates a positive outcome for all.

The project involved stabilizing and excluding a stretch of creek located on an active dairy farm. Prior to contacting the district for assistance, the landowner made several attempts to fix the crossing on their own with little success. Accelerated erosion and livestock access to the creek were contributing to the degradation of the creek bank, leading to the landowner losing the ability to safely cross the creek with equipment, in addition to the erosion encroaching upon structures. The potential solutions to the problem were not an easy sell to the landowner. The landowner was hesitant to implement a project with so



many safeguards in place, such as the fence and the 25- and 50 foot buffers, pipeline and tanks. Without intervention, streambank conditions continued to degrade, leading the landowner to make the decision to take the district's advice about success stories of other projects and apply it to his own situation.

"The plan was simple. Follow a certified engineer's streambank stabilization plan, install an approved creek crossing, add pipeline and tanks where permitted, put up the fence creating the necessary buffers and watch nature heal itself. The stream crossing is no longer affected by heavy downpours. The 25- and 50 foot buffer areas along the creek are full of vegetation helping hold the soil in place and filtering out runoff from the heavily used areas of the dairy farm," said Chance Phillips, a technician with the Christian County district.

The district is also in the process of getting back into the classroom with students to educate them on the importance of protecting our soils. Staff were able to spend time with the local Highlandville junior agriculture class to educate students about the importance of crop rotation and nutrient management through hands-on learning demonstrations. "It was a great experience for both the kids and us. One student made the comment that he couldn't wait to tell his grandpa about what he had learned. He said, 'he could really use this!' Hopefully, this is just one of many seeds that our district will be able to plant moving forward, " said Phillips.



CLARK

Number of Staff:

Board Members

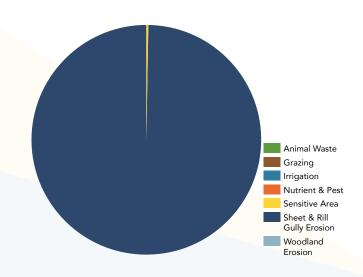
HENRY HEINZE | CHAIR EDWIN RINEY | MEM

ROGER SEDORE | VC

County District Contact

23923 State Highway 81 JCT HWY 136 & HWY 81 SOUTH Kahoka, MO 63445-9650 660-727-2955





Sheet & Rill Gully Erosion

Total Cost Share

\$ 1,600.00

\$ 386,611.47

\$ 388,211.47

\$ 89,802.13

\$ 89,802.13

Sensitive Areas

Total Cost Share

Sheet & Rill Gully Erosion

CLAY

Number of Staff:

1

Board Members

LANE HARTEL | MEM PHIL JOHNSON | VC

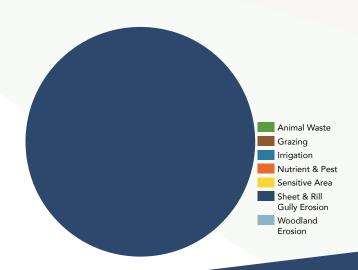
NORA REINHARDT | TREASURER GREG RHODUS | CHAIR

VACANT | SEC

County District Contact

1 Victory Drive Suite 100 Liberty, MO 64068-3813 816-781-5580







CLINTON

Number of Staff:

2

Board Members

RUSTY COSSINS | MEM LARRY RUNYAN | TREASURER

SCOTT SHREWSBURY | VC

GREG WADE | CHAIR

Grazing Management \$ 14,970.93

Sensitive Areas \$ 800.00

Sheet & Rill Gully Erosion \$ 455,439.36

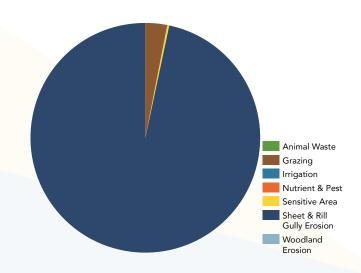
Total Cost Share \$ 471,210.29

VACANT | SEC

County District Contact

1800 W. Highway 116 Plattsburg, MO 64477-9528 816-539-3741





COLE

Number of Staff:

2

Board Members

KEVIN KERPERIN | TREASURER

JOHN LOESCH | CHAIR

ROY RAITHEL, JR | MEM

MARK THOMPSON | VC

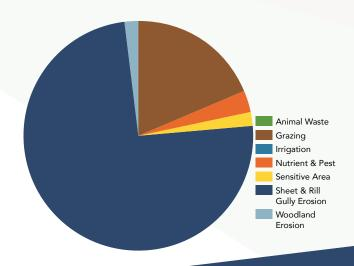
VACANT | SEC

County District Contact

1911 Boggs Creek Road Jefferson City, MO 65101 573-893-5188



Grazing Management	\$ 56,577.36
Nutrient & Pest	\$ 9,842.00
Sensitive Areas	\$ 5,576.42
Sheet & Rill Gully Erosion	\$ 225,567.71
Woodland Erosion	\$ 5,338.55
Total Cost Share	\$ 302,902.04





COOPER

Number of Staff:

2

Sheet & Rill Gully Erosion

Total Cost Share

\$ 306,997.54

\$ 306,997.54

Board Members

SETH BRENGARTH | VC

GREG HOFF | TREASURER

DAVID HUECKER | MEM

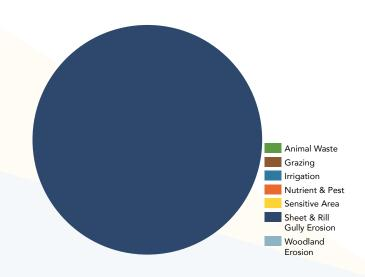
STEVE HUTH | CHAIR

TODD LORENZ | SEC

County District Contact

17066 Highway 87 Boonville, MO 65233 660-882-6347





CRAWFORD

Number of Staff:

Board Members

JOHN BELL | MEM

GATLIN BUNTON | SEC

ROBERT FOSHEE | VC

JOHN GLASER | CHAIR

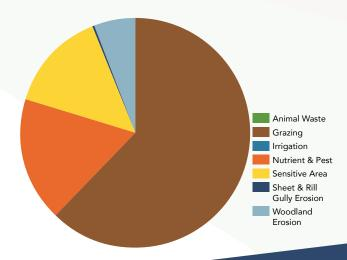
BARRY WEST | TREASURER

County District Contact

1050 Hwy 72 East, Suite 2 Rolla, MO 65401 573-364-6202



Grazing Management	\$ 18,805.73
Nutrient & Pest	\$ 5,300.00
Sensitive Areas	\$ 4,281.07
Sheet & Rill Gully Erosion	\$ 67.33
Woodland Erosion	\$ 1,740.13
Total Cost Share	\$ 30,194.26





DADE

Number of Staff:

2

Board Members

MICAH DOUBLEDEE | SEC DANNY ENGELAGE | MEM

LINDA MEDLEY | TREASURER

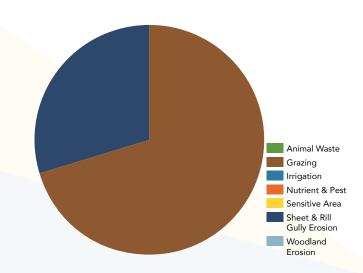
STEVE RICHTER | VC

CAROLE WITT | CHAIR

County District Contact

124 S. Highway 39 Greenfield, MO 65661 417-637-5993





Grazing Management

Total Cost Share

Sheet & Rill Gully Erosion

\$ 123,130.46

\$ 51,608.45

\$ 174,738.91

DALLAS

Number of Staff:

Board Members

TIM BROWNFIELD | MEM

JERRY DUFF | CHAIR

JAMES HAMILTON | VC

LYNETTE MILLER | TREASURER

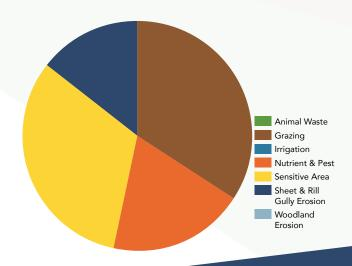
ANDY MCCORKILL | SEC

Sheet & Rill Gully Erosion Total Cost Share	\$ 18,983.09 \$ 133,954.59
Cl + 0 D:11 C E - :	¢ 40 000 00
Sensitive Areas	\$ 43,158.69
Nutrient & Pest	\$ 26,008.00
Grazing Management	\$ 45,804.81

County District Contact

1240 West Truman Buffalo, MO 65622-9106 417-345-2312







DAVIESS

Number of Staff:

2

Sheet & Rill Gully Erosion \$ 278,799.50

Total Cost Share

\$ 278,799.50

\$ 493,455.08

\$ 493,455.08

Board Members

TREVOR CLARK | CHAIR

LINCOLN CORNETT | MEM

TODD HIGGINS | SEC

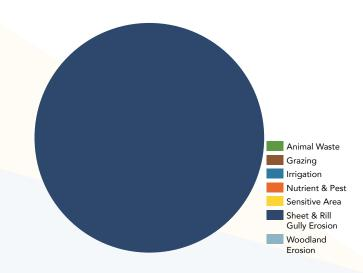
JOSEPH REED | TREASURER

ROLLAN SPILKER | VC

County District Contact

209 Ash Street Gallatin, MO 64640-1185 660-663-3732





Sheet & Rill Gully Erosion

Total Cost Share

DEKALB

Number of Staff:

Board Members

JIM CARLSON | VC

JUSTIN ELLIS | MEM

KENNY HAYTER | CHAIR

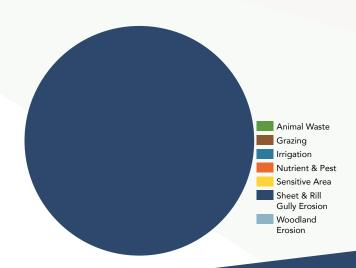
JIM HUMPHREY | SEC

SHAWN MEEK | TREASURER

County District Contact

1103 S. Polk Street Maysville, MO 64469 816-449-2118







DENT

Number of Staff: 3

Board Members

JAMES CROCKER | TREASURER PAUL HEITHOLD | CHAIR

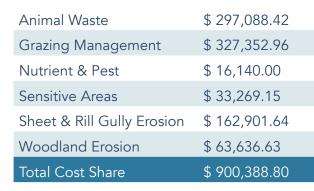
DREW JOHNSON | MEM CINDY MANNIS | VC

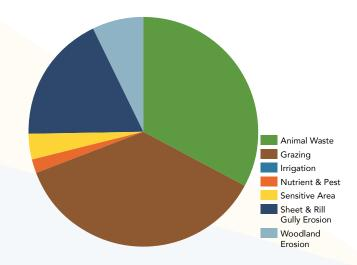
ERIC MEUSCH | SEC

County District Contact

1012 E. Scenic Rivers Blvd. Salem, MO 65560 573-729-4442







DOUGLAS

Number of Staff:

Board Members

JERRY GARRISON | CHAIR

DAVID KING | MEM

JOEL NORRIS | VC

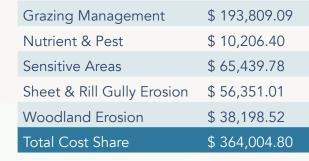
ELIZABETH PICKING | SEC

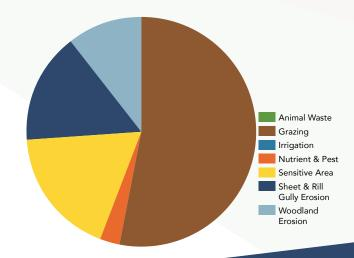
JIMMY RODGERS | TREASURER

County District Contact

1401 NW 10th Lane Ava, MO 65608 417-683-4816









DUNKLIN

Number of Staff:

3

Board Members

BRIAN BAIRD | VC BRAD MCPHERSON | TREASURER

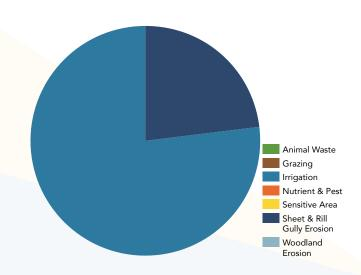
MIKE MILAM | SEC MIKE OLINGER | MEM

STEVE WORRELL | CHAIR

County District Contact

704 N. Bypass Kennett, MO 63857 573-888-2480





Sheet & Rill Gully Erosion

Irrigation

Total Cost Share

\$ 117,078.37

\$ 388,958.50

\$ 506,036.87

FRANKLIN

Number of Staff:

Board Members

DANIEL BRUNJES | CHAIR JOHN HELLING | VC

MATT HERRING | SEC SHEILA KLOPPE | MEM

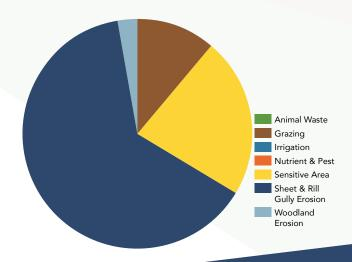
SUE KOCH | TREASURER

Grazing Management \$ 42,887.19 Sensitive Areas \$ 85,464.94 Sheet & Rill Gully Erosion \$ 243,527.81 Woodland Erosion \$ 9,821.09 Total Cost Share \$ 381,701.03

County District Contact

1004 Vondera Ave., Bldg 1 Union, MO 63084 636-583-2303







GASCONADE

Number of Staff:

Board Members

MATT HERRING | SEC HARVEY HESEMAN | MEM

LUKE MANGRUM | CHAIR

BRIAN ROST | VC

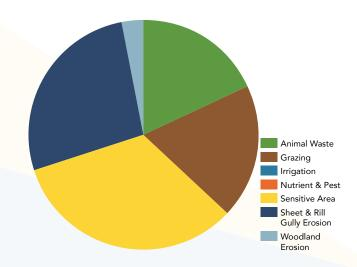
JOEL WEHMEYER | TREASURER

Animal Waste	\$ 49,932.50
Grazing Management	\$ 52,148.07
Sensitive Areas	\$ 91,497.75
Sheet & Rill Gully Erosion	\$ 74,255.83
Woodland Erosion	\$ 7,993.58
Total Cost Share	\$ 275,827.73

County District Contact

316 South Olive Owensville, MO 65066 573-437-3478







Each year, students from area schools join the Gasconade County SWCD staff and board members, along with staff from MU Extension, MDC, and NRCS from Gasconade, Osage, and Cole counties at White Mule Winery for a full day of educational activities. Topics include: aquatics (fishing), worms, drone demonstrations, forestry, baby animals, soil health with a rainfall simulator, and Missouri's wildlife. The children enjoy a lunch of hamburgers, chips, cookies, water and soda, prepared on-site by SWCD board members. Each student also receives a goody bag with an assortment of items from MDC, NRCS and SWCD: pencils, stickers, a ruler, coloring pages, crayons and booklets about various state animals and reptiles.

We can't thank Charlie and Karen Schlottach, owners of White Mule Winery, enough for all their support. Not only do they let us invade the winery for two days, but their only question to us is, "What do you need?" To say they are instrumental in the success of our field days is an understatement. We very much appreciate them and all they do.

We also appreciate our partner organizations who enthusiastically come out to help. There is no way we could put on this kind of an event without the support of NRCS, MU Extension, and MDC, all of whom provide materials and expert leadership.



GENTRY

Number of Staff: 3

Board Members

SHAWN DEERING | SEC JOHN DERKS | CHAIR

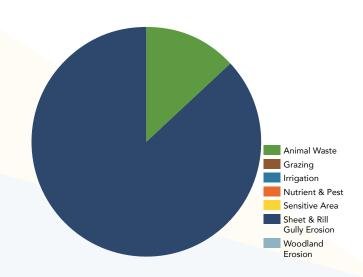
CARTER GILLESPIE | TREASURER RAYMOND SCHMITZ | VC

DAVID TEEL | MEM

County District Contact

512 E. Highway 136 Albany, MO 64402 660-726-5255





\$ 150,746.00

\$ 997,747.91

\$ 1,148,494.01

Animal Waste

Total Cost Share

Sheet & Rill Gully Erosion

GREENE

Number of Staff:

Board Members

ERIC BOWERS | TREASURER RANDY CORNER | MEM

DAVID HALL, JR. | CHAIR TOM HUFF | VC

KELLY MCGOWAN | SEC

Grazing Management \$ 28,389.40

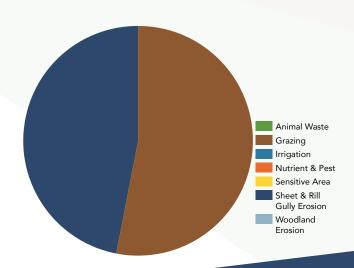
> Sheet & Rill Gully Erosion \$ 24,988.50

Total Cost Share \$ 53,377.90

County District Contact

688 S. State Hwy B, Suite 200 Springfield, MO 65802 417-831-5246







GRUNDY

Number of Staff:

3

Board Members

SCOTT FINLEY | SEC

ETHAN GRIFFIN | VC

JARED LAMMA | TREASURER

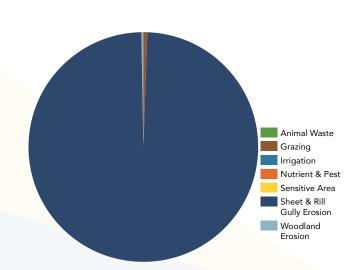
TYLER LOWREY | MEM

DAVID MESERVEY | CHAIR

County District Contact

3415 Oklahoma Avenue Trenton, MO 64683 660-359-5685





Grazing Management

Woodland Erosion

Total Cost Share

Sheet & Rill Gully Erosion

\$ 5,522.85

\$ 459.04

\$ 667,783.18

\$ 673,765.07

The Beef and Small Ruminant Waste Management (or N312) practice is under the animal waste management resource concern. This practice is utilized to manage waste from animal agriculture production that prevents and minimizes the degradation of soil and water resources in the surrounding area.





HARRISON

Number of Staff:

4

Board Members

MARVIN HARDING | TREASURER DARII

DARIN HUITT | VC

CLINT MEADOWS | MEM

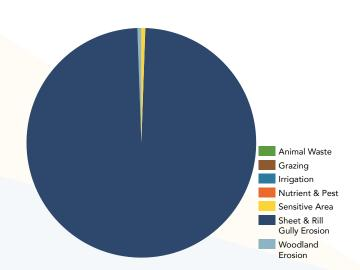
JENNIFER MILLER | SEC

CHARLEY SPILLMAN | CHAIR

County District Contact

1400 N. 41st Street Bethany, MO 64424-1776 660-425-7655





\$ 9,540.54

\$ 5,126.13

\$ 1,204,058.92

\$ 1,218,725.59

Sensitive Areas

Woodland Erosion

Total Cost Share

Sheet & Rill Gully Erosion

The Harrison County SWCD had a very productive fiscal year 2024 with several minor challenges along the way.

We had 128 cost-share contracts that claimed \$1,218,725.59 in cost-share dollars on 5,252.67 acres.

We offer 28 conservation practices to our county landowners, however, some are never utilized.

We also have available three no-till drills, a big bale mulcher, a Brillion Pulverizer, cover crop soil test rings, and some burn equipment for our landowners to rent. The drills were used on a total of 1,232 acres, the pulverizer was used on 217 acres, and the mulcher was used by 16 landowners on 19.5 acres during FY24.

We frequently measure drainage areas for road tubes for the county road and bridge crews.

Our staff has assisted with training and support to other SWCD staff members in Davies, Gentry, Grundy, Mercer and Caldwell counties.





HENRY

Number of Staff: 2

Board Members

DARLENE BASKINS | TREASURER JOHN DAMERON | VC

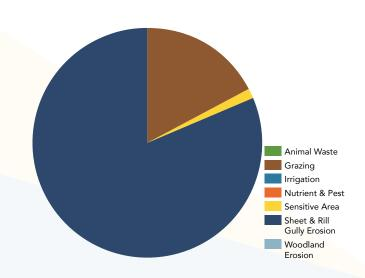
MIKE FELLHOELTER | CHAIR TRAVIS HARPER | SEC

KEVIN SWATERS | MEM

County District Contact

1306 N. 2nd Street Clinton, MO 64735 660-885-4100





Sheet & Rill Gully Erosion

Woodland Erosion

Total Cost Share

Grazing Management

Sheet & Rill Gully Erosion

Sensitive Areas

Total Cost Share

\$ 42,687.05

\$3,200.00

\$ 200,315.57

\$ 246,202.62

\$ 121,359.65

\$ 23,067.44

\$ 144,427.09

HICKORY

Number of Staff: 2

Board Members

CARL BUTTON | CHAIR BILL GUNTER | TREASURER

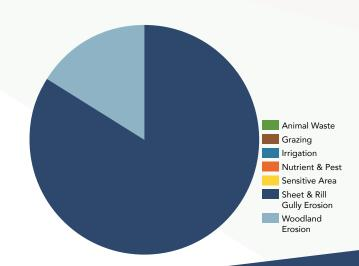
TERRY HALLERAN | SEC TIM LOGAN | MEM

PAUL RAINS | VC

County District Contact

254 Jackson St Hermitage, MO 65668 417-745-6613









Number of Staff:

Sheet & Rill Gully Erosion \$ 532,919.97

Total Cost Share \$ 532,919.97

Board Members

B J BAILEY | CHAIR

BRUCE BIERMANN | MEM

WAYNE FLANARY | SEC

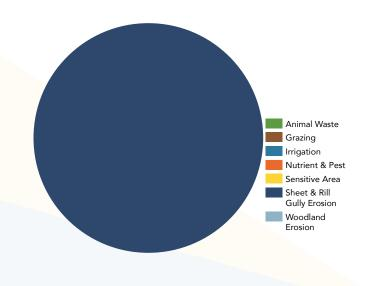
BOB HECK | TREASURER

BRAD KURTZ | VC

County District Contact

118 West Davis St. Mound City, MO 64470-1145 660-442-3173





HOWARD

Number of Staff:

Board Members

HEATHER CONROW | SEC

2

BEVERLY DOMETRORCH | VC

CODY MARTIN | CHAIR

BRUCE OSER | TREASURER

Sheet & Rill Gully Erosion \$ 346,761.29

Woodland Erosion \$8,544.95

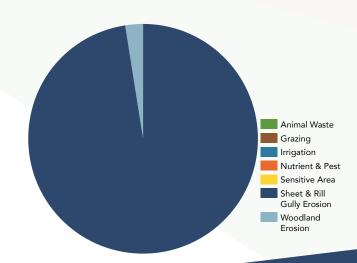
Total Cost Share \$ 355,306.24

CURTIS SANDERS | MEM

County District Contact

745 State Road DD Fayette, MO 65248 660-248-3358







HOWELL

Number of Staff:

2

Board Members

RANDY PACE | TREASURER ELIZABETH PICKING | SEC

JASON POOR | MEM

LARRY ROTHERMICH | VC

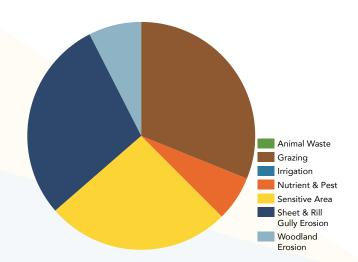
SUSIE WILLIAMS | CHAIR

Grazing Management	\$ 272,398.80
Nutrient & Pest	\$ 56,497.70
Sensitive Areas	\$ 229,558.32
Sheet & Rill Gully Erosion	\$ 252,303.90
Woodland Erosion	\$ 63,609.00
Total Cost Share	\$ 874,367.72

County District Contact

3210 Hoover Drive West Plains, MO 65775 417-256-7117





The Howell County SWCD had a very successful FY24. The district set a new record for cost-share dollars spent in the county. The district paid out \$958,547.64 on 189 contracts. These contracts consisted of 13 different practice types in five different resource concern areas.

The district sponsored a South Central Missouri Cattlemen's meeting in conjunction with MFA. Topics discussed at the meeting included taking and reading soil tests, using soil test results to make fertilizer decisions, fertilizer types and usages, selecting and using agriculture herbicides, annual and perennial forage options and cost-share opportunities available through the Howell County SWCD. Over 50 local producers attended the meeting.

The district made significant upgrades to its rental equipment in FY24. The district purchased a new Haybuster 107c no-till drill and a new Haybuster 77C with a native grass box. The district also received a new Kubota pendulum seeder from the Missouri Department of Conservation and a Great Plains 1006 no-till native-grass drill from the University of Missouri Feral Hog Elimination Partnership. With all of these planting options available, Howell County landowners were able to seed over 3,350 acres during FY24.

The Howell County SWCD is focused on helping area landowners with all of their farming, forage production and management, and soil and water conservation needs. District staff attended, assisted with and participated in events including grazing schools, University of Missouri Extension workshops and events, South Central Missouri Cattlemen's Association meetings, Missouri Farm Bureau meetings, and a variety of other events put on by different groups and organizations.

Overall, FY24 was a great year for the Howell County SWCD and FY25 is shaping up to be even better!





Number of Staff: 3

Sheet & Rill Gully Erosion

Total Cost Share

\$ 8,042.13 \$ 8,042.13

\$ 270,322.59

\$ 270,322.59

Board Members

MICHAEL LEE BOYER | MEM MARK CONNER | TREASURER

TONY HARBISON | CHAIR

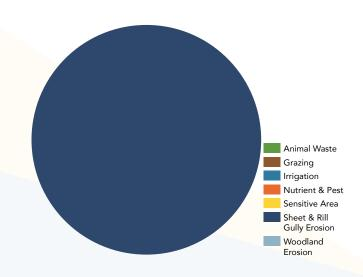
RUSSELL HAMILTON | VC

STEPHANIE SCHINDLER | SEC

County District Contact

123 West Wayne Ironton, MO 63650 573-546-6518





Sheet & Rill Gully Erosion

Total Cost Share

JACKSON

Number of Staff:

Board Members

JOHN CAMPBELL | VC

NIKKI MERHSON | MEM

ROB MONTGOMERY | CHAIR

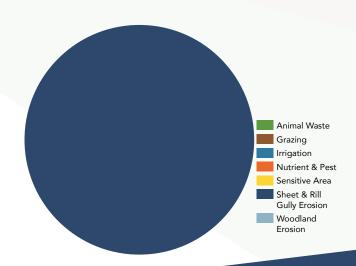
TAMRA REALL | SEC

TOM STOCK | TREASURER

County District Contact

1974 NW Copper Oaks Circle Blue Springs, MO 64015-8300 816-228-1161







JASPER

Number of Staff:

Board Members

GAY LYNNE DAWSON | CHAIR MICAH DOUBLEDEE | SEC

STEPHEN FREDRICKSON | MEM ROBERT POPE | VC

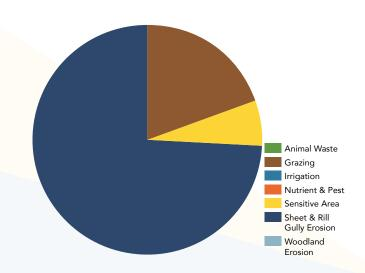
2

RICHARD STRAMEL | VC

County District Contact

416 E. Airport Drive Carthage, MO 64836-3408 417-358-8198





Grazing Management

Sheet & Rill Gully Erosion

Sensitive Areas

Total Cost Share

\$55,889.20

\$ 17,555.41

\$ 210,178.95

\$ 283,623.56

JEFFERSON

Number of Staff:

Board Members

CLARK DENNERT | CHAIR **CARL HABERSTROH** | TREASURER

SARAH HIGGINS | SEC

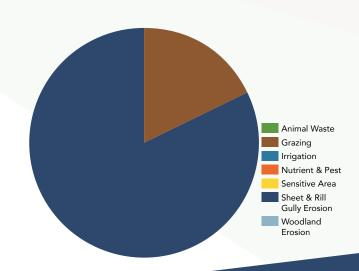
\$ 9,210.00 Grazing Management Sheet & Rill Gully Erosion \$41,984.40 **Total Cost Share** \$ 51,194.40

LARRY LINHORST | VC

County District Contact

10820 Hwy 21, Suite 203 Hillsboro, MO 63050-5208 636-789-2441







JOHNSON

Number of Staff:

3

Board Members

DAVID BERNT | MEM KEVIN BUCKSTEAD | CHAIR

TOM CRAIG | TREASURER

TRAVIS HARPER | SEC

Grazing Management \$ 2,149.50

Sheet & Rill Gully Erosion \$ 505,213.10

Woodland Erosion \$ 2,136.26

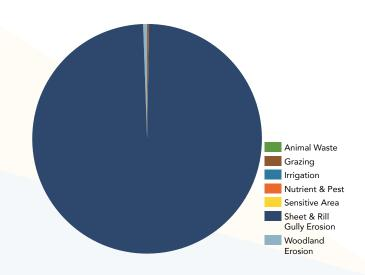
Total Cost Share \$ 509,498.86

DANNY WEIGAND | VC

County District Contact

727 PCA Road, Suite B Warrensburg, MO 64093 660-747-8200





Sheet & Rill Gully Erosion

Total Cost Share

KNOX

Number of Staff:

3

Board Members

DAN DEVLIN | VC

ZACHARY L ERWIN | SEC

LEON JAMES | CHAIR

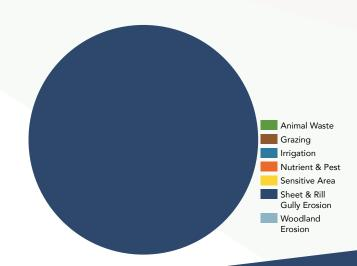
NENA PALMER | TREASURER

BILLY JOE WILKERSON | MEM

County District Contact

56187 Hwy 6 Edina, MO 63537-9603 660-397-2223







\$891,890.69

\$ 891,890.69

LACLEDE

Number of Staff: 2

Board Members

JUSTIN JOHNSON | TREASURER DUSTIN MARKS | MEM

ANDY MCCORKILL | SEC KEVIN MILLIKEN | CHAIR

Sensitive Areas \$21,247.20

Sheet & Rill Gully Erosion \$16,007.00

Woodland Erosion \$8,578.95

Total Cost Share \$143,022.29

\$ 97,189.14

\$ 37,218.00

\$ 576,493.04

\$ 613,711.04

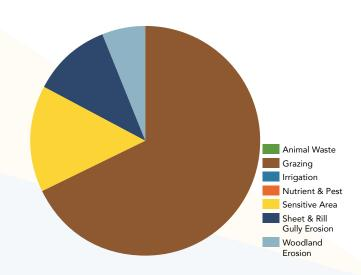
Grazing Management

CHARLES SULLIVAN | VC

County District Contact

1242 E. Deadra Drive Lebanon, MO 65536-1015 417-532-6305





Grazing Management

Total Cost Share

Sheet & Rill Gully Erosion

LAFAYETTE

Number of Staff:

Board Members

GREGORY COBB | TREASURER

STEVE DYER | VC

SARA HOMFELD | MEM

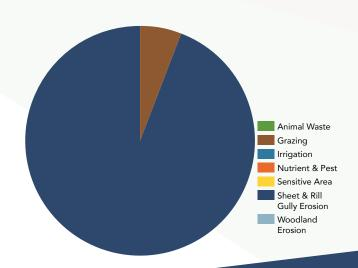
DOUG LIMBACK | MEM

KATIE NEUNER | SEC

County District Contact

120 W. 19th Street, Suite 103 Higginsville, MO 64037-1509 660-584-8732







LAWRENCE

Number of Staff:

Board Members

MARTY BLEVINS | TREASURER TIM NEELY | MEM

ANDREW SCHNAKE | MEM TIM SCHNAKENBURG | SEC

Grazing Management \$41,275.19

Sensitive Areas \$15,088.56

Sheet & Rill Gully Erosion \$154,348.12

Woodland Erosion \$1,684.35

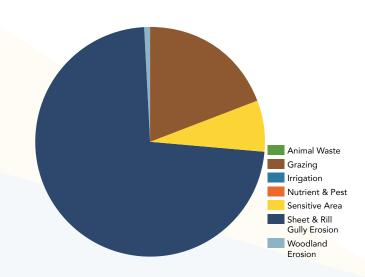
Total Cost Share \$212,396.22

JOHN WHEELER | CHAIR

County District Contact

10763 Highway 39 #G Mt. Vernon, MO 65712 417-466-7682





LEWIS

Number of Staff:

2

Board Members

GARY FELDKAMP | TREASURER RONALD KRUEGER | CHAIR

DANIEL MCCUTCHAN | MEM BRENDA SCHRECK | SEC

Sheet & Rill Gully Erosion \$ 263,319.40

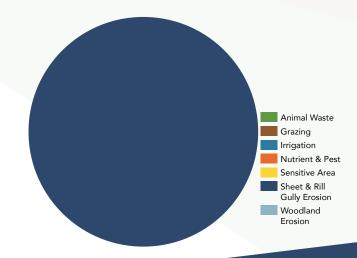
Total Cost Share \$ 263,319.40

RANDY SCOGGIN | VC

County District Contact

504 S. Washington Monticello, MO 63457 573-767-5276







LINCOLN

Number of Staff:

2

Board Members

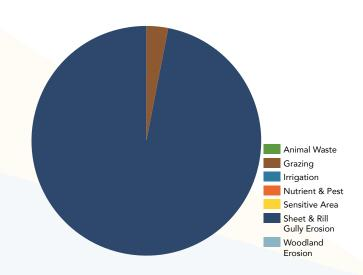
DAVID BURKEMPER | CHAIR CHARLES ELLIS | SEC

DALE ZUROWESTE | TREASURER

County District Contact

116 Frenchman Bluff Road Troy, MO 63379 636-528-4877





Sheet & Rill Gully Erosion

Total Cost Share

Grazing Management

Total Cost Share

Sheet & Rill Gully Erosion

\$8,895.00

\$ 277,707.19

\$ 286,602.19

\$ 666,066.77

\$ 666,066.77

LINN

Number of Staff:

3

Board Members

BO BROWN | VC

MATTHEW LAMBERT | MEM

TERRILL LANE | TREASURER


LARRY MUCK | CHAIR

VALERIE TATE | SEC

County District Contact

121 Pershing Road Brookfield, MO 64628 660-258-5732







LIVINGSTON

Number of Staff:

Board Members

DAVID MORRIS | VC TODD JONES | MEM

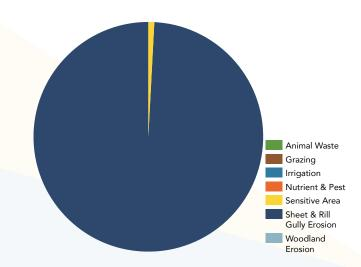
STEVE RADCLIFF | CHAIR JOSEPH ROBERTS | TREASURER

VALERIE TATE | SEC

County District Contact

1100 Morton Parkway Chillicothe, MO 64601-3723 660-646-5687





Sensitive Areas

Total Cost Share

Sheet & Rill Gully Erosion

\$ 5,124.58

\$ 496,141.19

\$ 501,265.77

The Livingston County SWCD is very proud of our relationship with the schools in the county. We really enjoy promoting agriculture and soil and water conservation practices to the youth. Getting them invested at an early age helps them understand the importance of protecting our resources. Having both state and national poster contest winners is something we are fortunate to claim in our county. Our district will be resuming the Partners in Education program to further excite and inspire youth to be good stewards of our natural resources. Pictured are some past winning posters.











MACON

Number of Staff:

Board Members

3

SAM JONES | VC RONALD MCHENRY | MEM

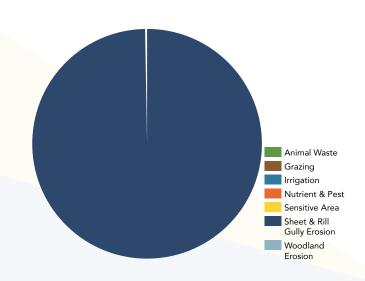
JASON MORRIS | SEC KEVEN OLIVER | CHAIR

TOMMY TETER | TREASURER

County District Contact

2108 US Hwy 63, Suite A Macon, MO 63552-9572 660-385-2616





\$800.00

\$ 425,590.07

\$ 426,390.07

\$ 1,600.00

\$ 139,562.83

\$ 141,162.83

Sensitive Areas

Total Cost Share

Sensitive Areas

Total Cost Share

Sheet & Rill Gully Erosion

Sheet & Rill Gully Erosion

MADISON

Number of Staff: 2

Board Members

DANNY GRAHAM | VC

DOUGLAS LANNERS

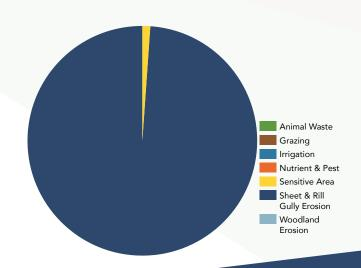
KENNETH LUNSFORD | MEM STEPHANIE SCHINDLER | SEC

J C SHETLEY | CHAIR

County District Contact

600 E. Main Street Fredericktown, MO 63645 573-783-5291







MARIES

Number of Staff: 2

Board Members

JENNIFER BAX | TREASURER GATLIN BUNTON | SEC

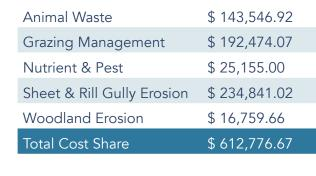
SAM HELTON | MEM JAN SKOUBY | CHAIR

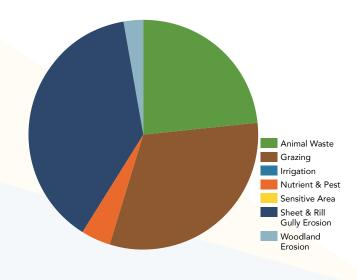
RODNEY SOUTHARD | VC

County District Contact

105 Parkway Vienna, MO 65582 573-422-3342







Sheet & Rill Gully Erosion

Total Cost Share

MARION

Number of Staff: 2

Board Members

BRAD BIER | TREASURER DONALD BOCK | CHAIR

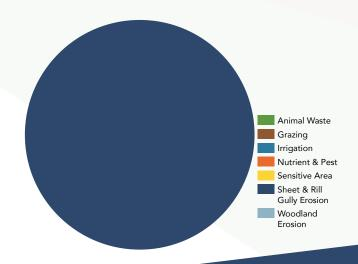
STEPHEN HAWKER | VC MARK LOVELACE | MEM

VACANT | SEC

County District Contact

6465 Highway 168, Suite B Palmyra, MO 63461-3023 573-769-3512







\$ 369,543.34

\$ 369,543.34

MCDONALD

Number of Staff:

2

Board Members

RAY BRATTIN | MEM ROSILAND LAYNE | CHAIR

KEITH LINDQUIST | TREASURER J

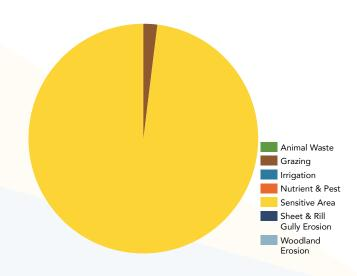
JENNIFER LUTES | SEC

RONNIE ROGERS | VC

County District Contact

1900 S. Hwy 71 Neosho, MO 64850 417-451-1366





Grazing Management

Sensitive Areas

Total Cost Share

Sensitive Areas

Total Cost Share

Sheet & Rill Gully Erosion

\$ 2,803.95

\$ 127,465.00

\$ 130,268.95

\$ 20,270.84

\$ 503,251.55

\$ 523,522.39

MERCER

Number of Staff:

Board Members

MARTY CROUSE | TREASURER ANTHONY HENKE | CHAIR

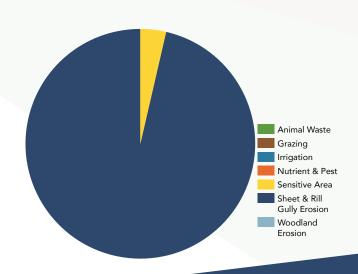
PHILLIP RHOADES | MEM RAYMOND ROGERS | VC

FINLEY SCOTT | SEC

County District Contact

20593 US Hwy 65 Princeton, MO 64673-9473 660-748-3857







MILLER

Number of Staff:

2

Board Members

KEVIN CARDWELL | MEM SHARON PATERSON | TREASURER

JIM SCHULTE | CHAIR

LISA TELLMAN | MEM

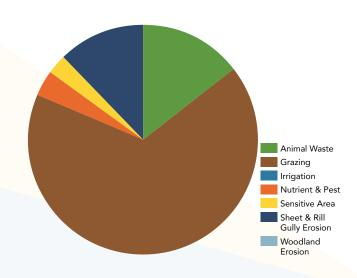
VACANT | SEC

Animal Waste	\$ 64,496.02
Grazing Management	\$ 296,501.62
Nutrient & Pest	\$ 16,864.60
Sensitive Areas	\$ 12,212.60
Sheet & Rill Gully Erosion	\$ 53,455.00
Total Cost Share	\$ 443,529.84

County District Contact

101 Industrial Park Road Eldon, MO 65026 573-392-5667





MISSISSIPPI

Number of Staff:

Board Members

DEBBIE CORSE | VC MARTIN HUTCHESON | MEM

TIMOTHY LAYTON | TREASURER STEPHEN MORROW | CHAIR

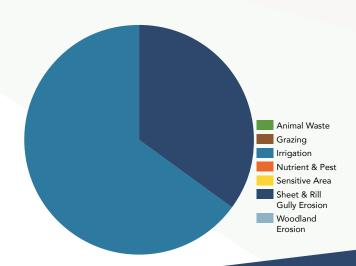
Sheet & Rill Gully Erosion \$ 43,114.01 Irrigation \$ 79,977.64 Total Cost Share \$ 123,091.65

ROBYN MULLOY | SEC

County District Contact

831 South Hwy 105 Charleston, MO 63834-8371 573-649-9951







MONITEAU

Number of Staff:

Board Members

3

JONI ROSS HARPER | SEC RICK MESSERLI | TREASURER

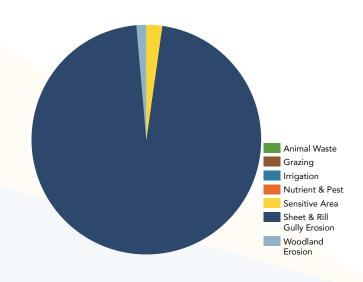
LARRY PETREE | VC BRYAN SEDGWICK | MEM

DOUG STREIN | CHAIR

County District Contact

410 W. Buchanan California, MO 65018 573-796-2010





Grazing Management

Total Cost Share

Sheet & Rill Gully Erosion

\$ 5,207.78

\$ 2,722.38

\$ 9,377.22

\$ 931,432.06

\$ 940,809.28

\$ 202,696.40

\$ 210,626.56

Sensitive Areas

Woodland Erosion

Total Cost Share

Sheet & Rill Gully Erosion

MONROE

Number of Staff: 4

Board Members

BRUCE COLEMAN | VC

MATT CRAIN | MEM

TRAVIS HASKELL | CHAIR

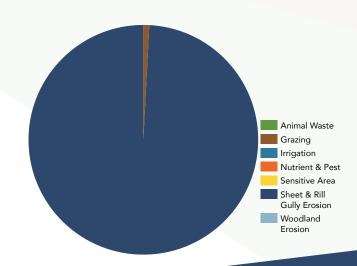
CHARLES HOLLAND | SEC

LONNIE WOLFE | TREASURER

County District Contact

18771 Hwy 15 Paris, MO 65275-9532 660-327-4117







MONTGOMERY

Number of Staff:

3

Board Members

BILL DEICHMAN | TREASURER JAMES GERDING | MEM

RUSTY LEE | SEC

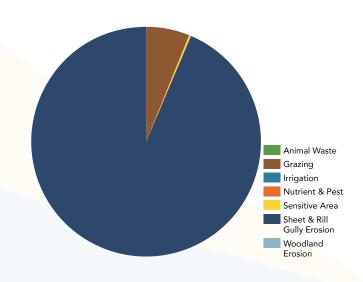
RICHARD KLEINSORGE | MEM

BRENDA VANBOOVEN | CHAIR

County District Contact

1013 S. Sturgeon Montgomery City, MO 63361 573-564-3715





Grazing Management

Sheet & Rill Gully Erosion

Sensitive Areas

Total Cost Share

\$ 21,697.77

\$ 1,223.32

\$ 330,818.73

\$ 353,739.82

MORGAN

Number of Staff:

3

Board Members

GARRIN BAUGHMAN | VC JONI ROSS HARPER | SEC

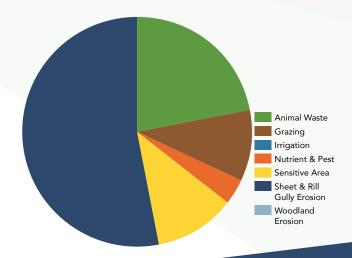
JOSH WITTE | CHAIR

County District Contact

100 S. Burke Street Versailles, MO 65084 573-378-5822



Animal Waste \$ 44,326.00
Grazing Management \$ 20,082.92
Nutrient & Pest \$ 7,170.90
Sensitive Areas \$ 23,089.20
Sheet & Rill Gully Erosion \$ 106,511.38
Total Cost Share \$ 201,180.40





NEW MADRID

Number of Staff:

3

Board Members

CINDY FAULKNER | CHAIR DENIS MCCRATE | TREASURER

RICHARD RICKMAN | SEC

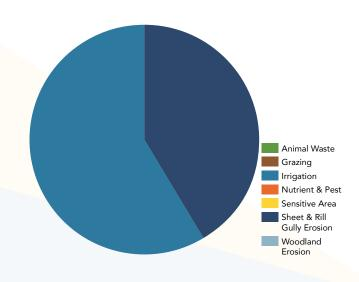
ERIC TOWERY | MEM

JOE WOOLVERTON | VC

County District Contact

495-C Hwy 61 New Madrid, MO 63869-1641 573-748-2557





Sheet & Rill Gully Erosion

Irrigation

Total Cost Share

\$ 247,025.42

\$ 346,737.71

\$ 593,763.13

NEWTON

Number of Staff:

Board Members

ROBIN FARMER | MEM MICHAEL GODFREY | TREASURER

DAVID HIMMERICH | CHAIR

JENNIFER LUTES | SEC

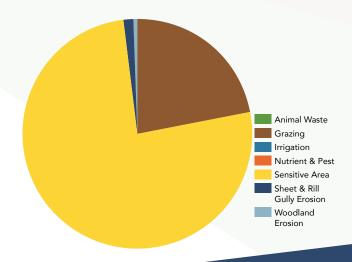
Total Cost Share	\$ 394,891.31
Woodland Erosion	\$ 1,097.77
Sheet & Rill Gully Erosion	\$ 5,871.50
Sensitive Areas	\$ 300,854.81
Grazing Management	\$ 87,067.23

LUCAS THOGMARTIN | VC

County District Contact

1900 S. Hwy 71 Neosho, MO 64850 417-451-1366







Total Cost Share

\$ 1,723,307.01

NODAWAY Number of Staff:

Board Members

SHAWN FRUEH | TREASURER

GWEN FUNK | SEC

GARY MATTSON | VC

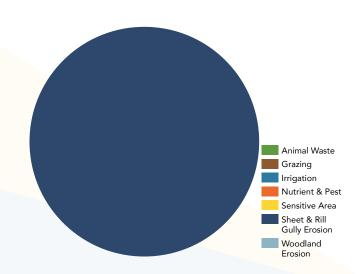
JARED STIENS | CHAIR

MICHAEL VEST | MEM

County District Contact

502 W. South Hills Dr. #101 Maryville, MO 64468 660-582-7125





In fiscal year 2021, the Soil and Water District Commission provided Nodaway County with \$200,000 for conservation practices to assist in improving the water quality in Mozingo Lake, the sole provider for drinking water to roughly 10,000 Maryville citizens, plus additional individuals in surrounding areas. COVID impacted our ability to spend funds, so we only obligated \$12,116.50 in FY21. In FY22, we were able to spend \$43,715.77, and for FY23 we spent \$44,660.13. We have \$22,037.38 contracted so far in FY24 with a total of \$122,529.78 spent to date. More funds would have been exhausted sooner, however, Mozingo Lake received enough attention to receive federal funding through an Mississippi River Basin Healthy Watersheds Initiative program, which has spent upwards of \$1.5 million to date on conservation practices within the watershed. We want to thank the commission for providing the \$200,000 for conservation practices!

On average Nodaway County SWCD provides producers \$1 million for terraces, \$150,000 for cover crops, \$150,000 for structures and \$15,000 for seedings. Producers are limited to receiving funding for engineering practices (structures and terraces) until the third fiscal year after receiving funds. Producers are also limited to either 133 acres for a one or two species mix or 100 acres for a three or more species mix. This allows us to provide funds to more and different producers each year. We utilize a lottery system for our structures and terraces. We recently decided to change our terrace process to a lottery system to make our office more efficient and effective. We have a week long cover crop sign up period the last week of July annually. Any producer that contacts us that week is guaranteed a contract. If producers contact us the following week(s) they are added to a waitlist, and if budgeted funds haven't been exhausted, then we obligate funds to producers on the waitlist.



OREGON

Number of Staff:

2

Board Members

TOM BULL | VC

DALE JEDLICKA | MEM

TRAVIS MCBRIDE | TREASURER

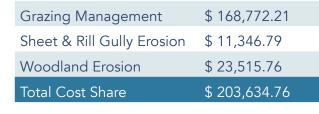
HALEY SCHWANTZ | SEC

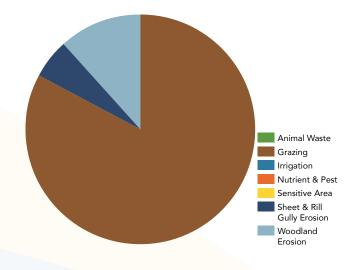
DAVID STUBBLEFIELD | CHAIR

County District Contact

Route 72 Box 2924 Alton, MO 65606 417-778-7561







The Oregon County Soil and Water Conservation District had a fantastic year in FY24. Even though our district experienced staff turnover, our cost-share program ended the year as one of our strongest. Cost-share payments were made on 38 contracts totaling \$203,634.76. This resulted in assisting approximately 25 landowners in Oregon County. The county landowners received assistance in the following resource concerns:

- Grazing Management
 - o Payments totaled \$11,346.79 in this resource concern
 - o Approximately \$5,673.39 per contract
- Sheet and Rill / Gully Erosion
 - o Payments totaled \$168,772.21 in this resource concern
 - o Approximately \$6,750.88 per contract
- Woodland Erosion
 - o Payments totaled \$23,515.76 in this resource concern
 - o Approximately \$3,359.39 per contract

Educational programs are a powerful tool that the Oregon County SWCD uses to demonstrate the importance of agriculture. We take pride in hosting two programs that provide resources to multiple generations. The first educational program is our annual grassland evaluation pre-test, which was held Sept. 26, 2023, at J&S Ranch in Koshkonong. Students were provided a testing site for a mock grassland evaluation test. There were 77 students from eight schools who attended the pre-test. Afterward, lunch was served to the students, advisors, and assisting partner staff. The school advisors then had the opportunity to take their students back through the site for

additional training. The second education program was held Oct. 7, 2023, at Thayer High School in Thayer. The 10th Annual Farm Trade Show featured 50 agriculture-related vendors displaying their products. There were approximately 600 people in attendance from Missouri and Arkansas. Local businesses co-sponsored the door prize of a portable grain bin including the first grain fill up.

The Oregon County SWCD finished FY24 on a very positive note and looks forward to seeing how FY25 progresses.



10th Annual Farm Trade Show



OSAGE

Number of Staff:

3

Board Members

LUKE DEEKEN | VC

DHRUBA DHAKAL | SEC

JACOB KEIHOLZ | MEM

RYAN KLIETHERMES | CHAIR

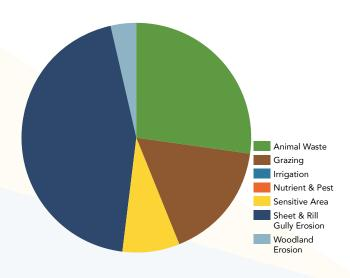
LENNIE VOSS | TREASURER

County District Contact

1315 East Main Linn, MO 65051 573-897-3797



Animal Waste	\$ 235,952.00
Grazing Management	\$ 143,264.41
Sensitive Areas	\$ 67,844.56
Sheet & Rill Gully Erosion	\$ 383,175.00
Woodland Erosion	\$ 30,317.79
Total Cost Share	\$ 860,553.98





Fencing is an available component for several cost-share practices offered by the Soil and Water Conservation Program. Several fencing options are depicted to Women in Ag. landowners at an annual field day.



OZARK

Number of Staff:

Board Members

CHLOE COLLINS | SEC TJ LEWIS | TREASURER

TRAVIS MCCONNAUGHY | MEM

2

J D MCKEE | CHAIR

 Grazing Management
 \$ 494,700.44

 Nutrient & Pest
 \$ 2,706.80

 Sensitive Areas
 \$ 84,471.03

 Woodland Erosion
 \$ 14,561.36

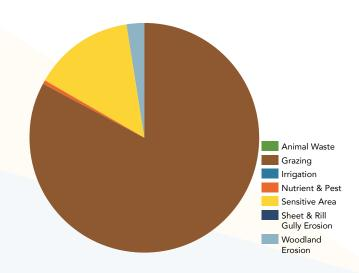
 Total Cost Share
 \$ 596,439.63

MARTY MORRISON | VC

County District Contact

P.O. Box 476 111 N. Main Gainesville, MO 65655 417-679-4876





Sheet & Rill Gully Erosion

Irrigation

Total Cost Share

PEMISCOT

Number of Staff:

Board Members

KEVIN GILMORE | MEM

MIKE MILAM | SEC

BRIAN WALDROP | VC

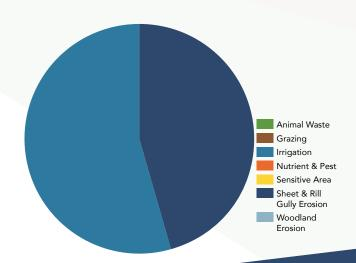
JOHNNY WATKINS | CHAIR

PATRICK TURNAGE | TREASURER

County District Contact

1206 Hwy 84 West Caruthersville, MO 63830-0903 573-333-1923







\$ 248,253.05 \$ 294,457.34

\$ 542,710.39

PERRY

Number of Staff:

3

Board Members

DONNA AUFDENBERG | SEC

JEFFREY HAERTLING | CHAIR

MARY LEIBLE | MEM

DONNA TELLE | VC

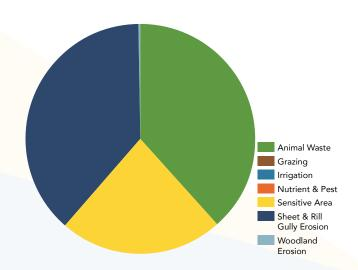
Animal Waste	\$ 220,808.14
Sensitive Areas	\$ 131,818.61
Sheet & Rill Gully Erosion	\$ 218,103.39
Woodland Erosion	\$ 1,268.36
Total Cost Share	\$ 571,998.50

AARON VERSEMAN | TREASURER

County District Contact

1003 N. Main Perryville, MO 63775 573-547-4077







The Terrace System with Tile (or DSL-44) practice offered under the sheet and rill/gully erosion resource concern applies to cropland where soil erosion by water and excessive water runoff are problems.



PETTIS

Number of Staff:

4

Board Members

NICHOLAS ASBURY | MEM CHARLES HARDY | TREASURER

ALAN REAM | CHAIR

MARK RIECKHOFF | VC

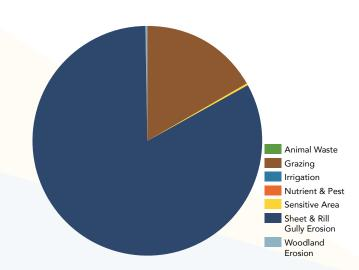
Total Cost Share	\$ 521,548.16
Woodland Erosion	\$ 1,304.12
Sheet & Rill Gully Erosion	\$ 431,401.84
Sensitive Areas	\$ 1,600.00
Grazing Management	\$ 87,242.20

EUGENE SCHMITZ | SEC

County District Contact

1407 W. 32nd Street Sedalia, MO 65301 660-826-3339





In FY24, Pettis County SWCD obligated close to \$70,000 in the grazing management resource concern, which is one of our largest amounts yet.

The Pettis County office participates in Women in Ag, Area Envirothon, State Envirothon, and the planning committees.

Our district has several pieces of equipment available for landowner use, and FY24 was one of our busiest years with the rental equipment servicing around 100 landowners. Rental equipment the district has purchased through local funds and available to landowners includes:

- 15' John Deere Drill
- 10' Great Plains Drill
- 6' Truax Drill
- Silt Fence Plow
- Highline Bale Pro Mulcher

Our board members include: Alan Ream, Mark Rieckhoff, Gene Schmitz, Nicholas Asbury and Charles Hardy. Our board chairmen has served 22 years, and our board is very supportive of retaining good employees through increased wages and great benefits as shown by their fundraising efforts in order to support paying their employees from local funds. They truly understand their role as supervisors and have created an environment where their employees can be successful.



PHELPS

Number of Staff: 2

Board Members

DENNIS BRANSTETTER | TREASURER BRIAN DEAN | MEM

MARK HAVENS | VC DOUG MELTON | CHAIR

VACANT | SEC

Total Cost Share	\$ 156,287.67
Woodland Erosion	\$ 17,017.42
Sheet & Rill Gully Erosion	\$ 1,089.16
Sensitive Areas	\$ 6,785.57
Nutrient & Pest	\$ 11,943.40
Grazing Management	Ψ 117, 1 32.12

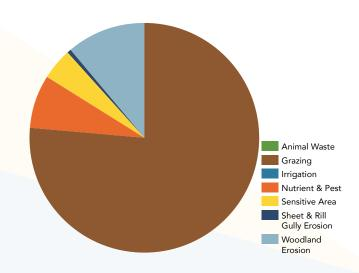
\$ 119 452 12

Grazing Management

County District Contact

1050 Hwy 72 East #2 Rolla, MO 65401 573-364-6202





PIKE

Number of Staff:

Board Members

CHARLIE BECKER | TREASURER CURTIS DELGMAN | VC

JUSTIN KEAY | SEC PATRICK REUTHER | MEM

COLE G WYBLE | CHAIR

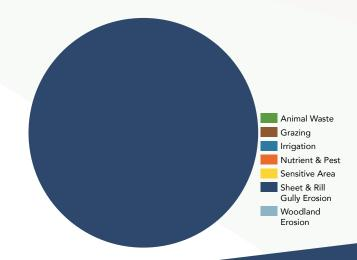
Sheet & Rill Gully Erosion \$ 135,857.61

Total Cost Share \$ 135,857.61

County District Contact

1220 S. Business 61 Bowling Green, MO 63334-5220 573-324-3201







PLATTE

Number of Staff:

1

Board Members

MARGARET BABER | TREASURER DAVID W. MILLER | CHAIR

GARY OBERDIEK | MEM

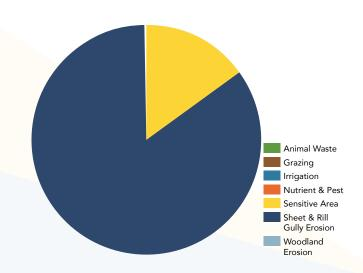
HAL SWANEY | VC

VACANT | SEC

County District Contact

P.O. Box 1220 1209 Branch Street Platte City, MO 64079-1220 816-431-5476





\$ 14,359.81

\$ 80,428.65

\$ 94,788.46

Sensitive Areas

Total Cost Share

Sheet & Rill Gully Erosion

POLK

Number of Staff:

2

Board Members

BEN GORDEN | CHAIR

DAVID HALE | TREASURER

QUENT RIEDESEL | MEM

KEITH STEVENS | VC

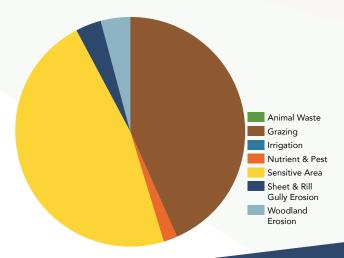
WESLEY TUCKER | SEC

County District Contact

1333 East Broadway Bolivar, MO 65613 417-326-5993



Grazing Management	\$ 33,673.70
Nutrient & Pest	\$ 1,530.00
Sensitive Areas	\$ 36,606.46
Sheet & Rill Gully Erosion	\$ 2,798.24
Woodland Erosion	\$ 3,026.16
Total Cost Share	\$ 77,634.56





PULASKI

Number of Staff:

2

Board Members

RUDRA BARAL | SEC GREG BLACK | VC

RANDY DOYLE | MEM

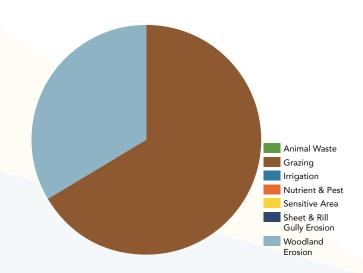
TONY DYE |

WAYNE MITSCHELE | CHAIR

County District Contact

301 Historic Hwy 66, #201 Waynesville, MO 65583 573-774-4767





Grazing Management

Woodland Erosion

Total Cost Share

\$ 40,115.47

\$ 20,206.89

\$ 60,322.36

PUTNAM

Number of Staff:

2

Board Members

TIMOTHY FERNANDEZ | VC

DOUG HYLE | TREASURER

LARRY HORNADAY | MEM

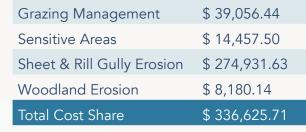
JEFF LUTZ | CHAIR

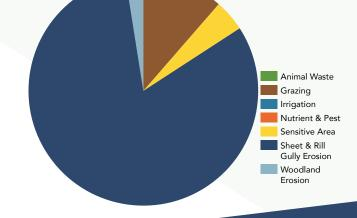
VACANT | SEC

County District Contact

28988 US Highway 136 Unionville, MO 63565 660-947-3272









RALLS

Number of Staff:

2

Board Members

JERRY ALLEN | CHAIR JONATHAN CHIPMAN | MEM

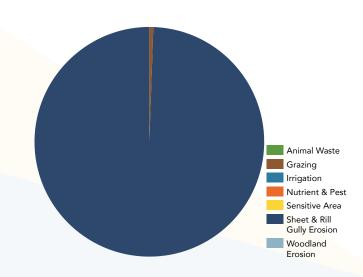
ADAM GATSON | VC JODY KETSENBURG | TREASURER

DANIEL MALLORY | SEC

County District Contact

17623 Hwy 19, Suite 3 New London, MO 63459 573-985-8631





Grazing Management

Total Cost Share

Sheet & Rill Gully Erosion

\$ 2,227.50

\$ 291,062.08

\$ 293,289.58

RANDOLPH

Number of Staff:

Board Members

RYAN BRITT | VC

BILL CHINN | CHAIR

DHRUBA DHAKAL | SEC

JOAN JOSEPH | TREASURER

Nutrient & Pest \$ 14,104.00

Sensitive Areas \$4,093.45

Sheet & Rill Gully Erosion \$ 644,305.77

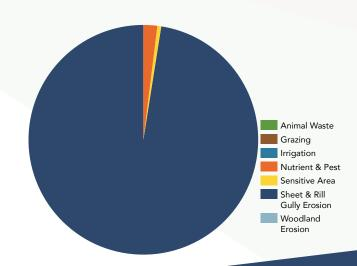
Total Cost Share \$ 662,503.22

MICHAEL WIENHAUS | MEM

County District Contact

2995 County Road 1325 Moberly, MO 65270-5135 660-263-5702







RAY

Number of Staff: 3

Board Members

JON DANA | CHAIR LARRY HALL | VC

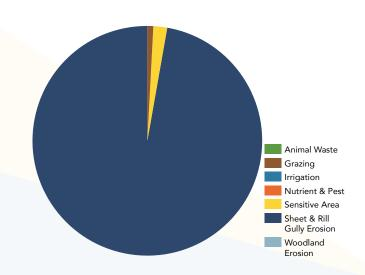
JEFF NAIL | MEM KATIE NEUNER | SEC

MIKE TAYLOR | TREASURER

County District Contact

500 Wollard Blvd. Richmond, MO 64085-2910 816-776-7063





Grazing Management

Total Cost Share

Sheet & Rill Gully Erosion

Grazing Management

Sheet & Rill Gully Erosion

Sensitive Areas

Total Cost Share

\$ 6,623.37

\$ 14,817.01

\$ 723,539.53

\$ 744,979.91

\$ 7,785.60

\$ 18,690.49

\$ 26,476.09

REYNOLDS

Number of Staff:

Board Members

ROBERT COPELAND | VC RON COOK | MEM

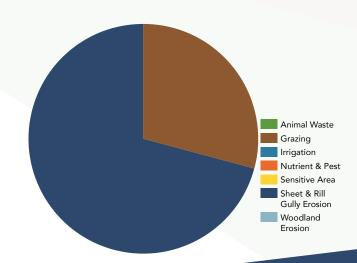
DOUG FITZGERALD | TREASURER WESLEY ROBERTS | CHAIR

STEPHANIE SCHINDLER | SEC

County District Contact

PO Box 13 2310 Green Street Centerville, MO 63633 573-648-1112







RIPLEY

Number of Staff: 2

Board Members

CHUCK ALDRICH | TREASURER MIKE ARMOUR | CHAIR

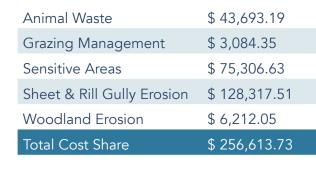
JASON MORRIS | SEC PAT RAWLINGS | VC

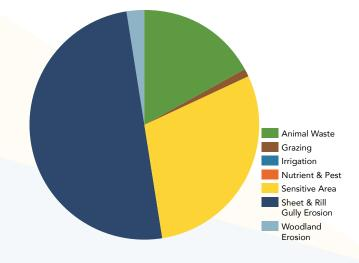
MARY SCOTT | MEM

County District Contact

#3 Confederate Ridge Road Doniphan, MO 63935-9466 573-996-7116







Sheet & Rill Gully Erosion

Total Cost Share

SALINE

Number of Staff:

Board Members

SHANNON DOWELL | MEM TOM FENNER | VC

3

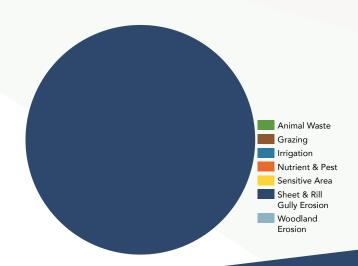
KATHI MECHAM | SEC JIM ED PEEL | CHAIR

DUANE POMERENKE | TREASURER

County District Contact

704 North Miami Marshall, MO 65340 660-886-7447







\$ 622,116.45

\$ 622,116.45

SCHUYLER

Number of Staff:

Board Members

EDGAR BERRY | CHAIR DARLA CAMPBELL | SEC

IVAN KADEN | MEM

2

JOSH SPRAGUE | VC

Grazing Management \$ 5,449.65

Sensitive Areas \$ 8,686.88

Sheet & Rill Gully Erosion \$ 337,042.94

Woodland Erosion \$ 3,201.39

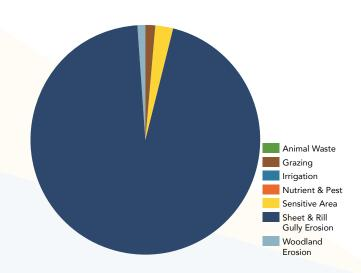
Total Cost Share \$ 354,380.86

STEVE WEOHR | TREASURER

County District Contact

205 S. Green Street Lancaster, MO 63548-0249 660-457-3716





SCOTLAND

Number of Staff:

Board Members

JAMES BAKER | VC

MICHAEL BILLINGS | CHAIR

HENRY BLESSING | MEM

LISA DOSTER | SEC

Sensitive Areas \$7,017.78

Sheet & Rill Gully Erosion \$1,149,323.52

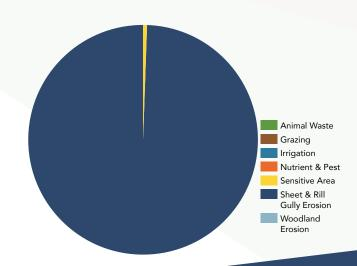
Total Cost Share \$ 1,156,341.30

CURT TRIPLETT | TREASURER

County District Contact

19823 US Highway 136 Memphis, MO 63555-9734 660-465-7251







SCOTT

Number of Staff:

2

Board Members

LARRY BLATTEL | CHAIR

STEVE MINNER | VC

ANTHONY OHMES | SEC

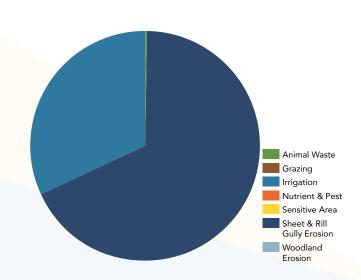
JOE PATTENGILL | TREASURER

CALEB PRIGGEL | MEM

County District Contact

6458 State Highway 77 Benton, MO 63736 573-545-3512





\$ 2,000.00

\$ 314,376.99

\$ 147,514.50

\$ 463,891.49

Animal Waste

Total Cost Share

Irrigation

Sheet & Rill Gully Erosion

SHANNON

Number of Staff:

Board Members

GARRY CUTTS | VC

BRETT HOWELL | MEM

CLINTON (BUTTER) REEVES | TREASURER

HALEY SCHWANTZ | SEC

Grazing Management \$ 110,337.36

Sensitive Areas \$ 23,104.75

Sheet & Rill Gully Erosion \$ 5,780.44

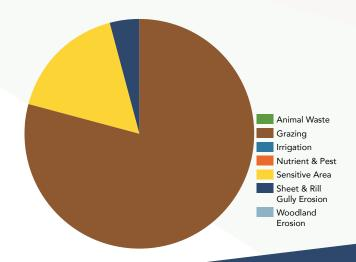
Total Cost Share \$ 139,222.55

ANDY STEIN | CHAIR

County District Contact

P.O. Box 297 124 S Main St Eminence, MO 65466-0297 573-226-5663







Number of Staff:

\$ 824,770.60

Total Cost Share

\$ 824,770.60

2

Board Members

E.W. CARROLL | MEM

MIKE DAUGHERTY | TREASURER

CARRIE ELSEN | SEC

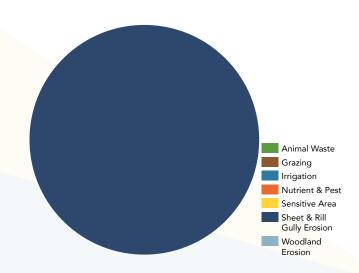
ALAN SCHWANKE | CHAIR

SCOT SHIVELY | VC

County District Contact

P.O. Box 158 210 E. Main Shelbyville, MO 63469-0158 573-633-2211





The Stream Protection (or WQ10) practice offered under the Sensitive Areas Resource Concern is utilized by landowners wishing to exclude livestock from a stream allowing the reduction of excess sediment, organic matter, nutrients and pests from surface runoff.





Number of Staff:

Total Cost Share

\$ 70,928.90

\$70,928.90

Board Members

ADAM BONDERER | CHAIR

BOB FEISE | TREASURER

ELIHU ISELE | SEC

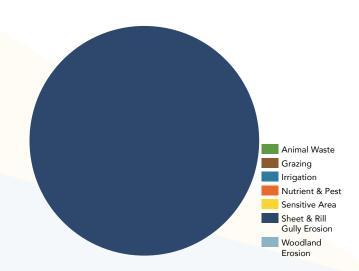
JIM PETERSON | VC

BRUCE SIEM | MEM

County District Contact

160 St. Peters Centre Blvd. St. Peters, MO 63376-1695 636-922-2833





These terraces were constructed in St. Charles County with technical assistance from the Natural Resources Conservation Service. Cost share was provided by St. Charles County SWCD. The terraces were constructed as narrow base terraces. Both the front and backslope of the terraces are planted with grass and not farmed. Underground outlets consisting of an intake and an underground conduit were used.





ST. CLAIR

Number of Staff:

3

Board Members

TADD BARNETT | CHAIR

DAVID BROWN | SEC

HAROLD CATT | VC

SIEGISMUND GEORGE | MEM

Grazing Management \$ 36,312.12

Sensitive Areas \$ 22,433.27

Sheet & Rill Gully Erosion \$ 86,673.06

Woodland Erosion \$ 6,448.69

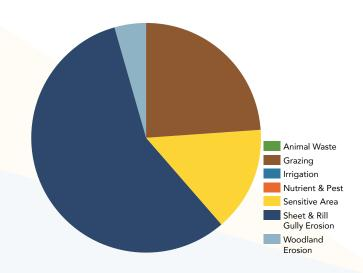
Total Cost Share \$ 151,867.14

BRETT RAINS | TREASURER

County District Contact

3835 NE Hwy 13 Osceola, MO 64776-9500 417-646-8108





ST. FRANCOIS

Number of Staff:

Board Members

KENDRA GRAHAM | SEC

JIM HOWARD | MEM

GLENN JARVIS | VC

JAMES PLUMMER | CHAIR

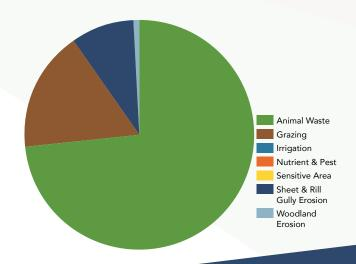
WARREN SHELLEY | TREASURER

Animal Waste \$ 184,153.00 Grazing Management \$ 42,392.33 Sheet & Rill Gully Erosion \$ 22,680.01 Woodland Erosion \$ 1,688.54 Total Cost Share \$ 250,914.03

County District Contact

812 Progress Drive Farmington, MO 63640-9157 573-756-6488







Number of Staff:

Sheet & Rill Gully Erosion \$ 435.00

Total Cost Share \$ 435.00

Board Members

JAMES BURTELOW | VC

ELIHU ISELE | SEC

DAVID SKAER | CHAIR

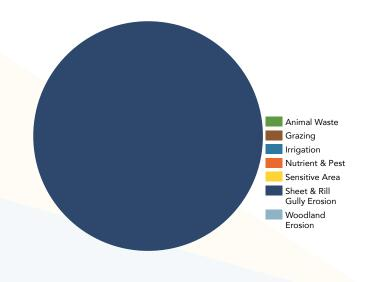
VACANT | MEM

VACANT

County District Contact

160 St. Peters Centre Blvd. Suite 212 St. Louis, MO 63376-1695 636-922-2833





STE. GENEVIEVE

Number of Staff:

_

Board Members

PAUL ARNOLD | MEM

JANET BRAUN | CHAIR

KATE KAMMLER | SEC

KENNETH NAEGER | VC

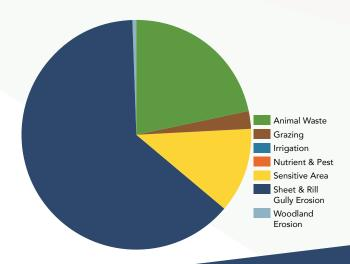
DALE THOMURE | TREASURER

County District Contact

711 Pointe Basse Drive Ste. Genevieve, MO 63670 573-883-3566



Animal Waste	\$ 100,000.00
Grazing Management	\$ 12,150.00
Sensitive Areas	\$ 55,031.12
Sheet & Rill Gully Erosion	\$ 291,504.15
Woodland Erosion	\$ 2,340.90
Total Cost Share	\$ 461,026.17





STODDARD

Number of Staff:

4

Board Members

ALLEN BELOW | CHAIR PA

PATRICK HOBBS | VC

KERRY WAYNE LASTERS II | TREASURER

JASON MAYER | MEM

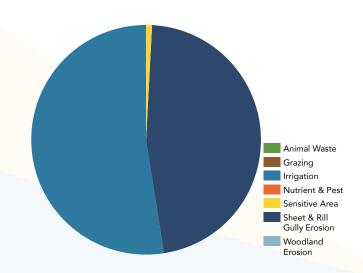
SASON WATER | WI

SCOTT SMOTHERS | SEC

County District Contact

18450 Ridgeview Lane Dexter, MO 63841-9776 573-624-5939





470,484.89

\$8,800.00

\$ 418,905.33

\$898,190.22

Irrigation

Sensitive Areas

Total Cost Share

Sheet & Rill Gully Erosion

STONE

Number of Staff:

2

Board Members

DIANE ASHER | VC

LATISHIA CLARK | TREASURER

LARRY ISRAEL | CHAIR

JERRY YOUNGBLOOD | MEM

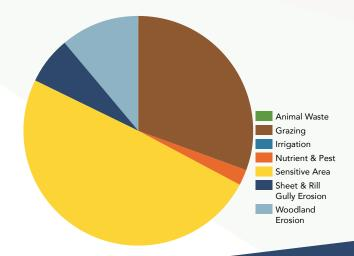
TIM SCHNAKENBERG | SEC

County District Contact

108 Cortney Lane, Suite B Crane, MO 65633 417-723-8389



Grazing Management	\$ 111,427.62
Nutrient & Pest	\$ 7,493.00
Sensitive Areas	\$ 179,176.04
Sheet & Rill Gully Erosion	\$ 24,470.58
Woodland Erosion	\$ 39,655.64
Total Cost Share	\$ 362,222.88





SULLIVAN

Number of Staff:

Board Members

RICK AYERS | TREASURER DENNIS FOSTER | VC

4

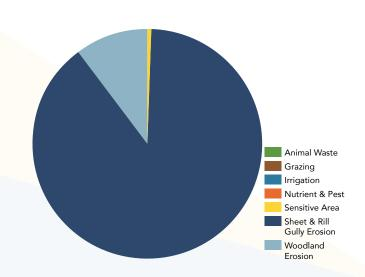
STEVE HODGE | MEM JIM HOSELTON | CHAIR

VALERIE TATE | SEC

County District Contact

23487 Eclipse Drive Milan, MO 63556 660-265-3440





\$ 3,200.00

\$ 353,489.04

\$ 39,803.21

\$ 719.50

\$ 150,000.00

\$ 150,719.50

\$ 396,492.25

Sensitive Areas

Woodland Erosion

Total Cost Share

Nutrient & Pest

Sensitive Areas

Total Cost Share

Sheet & Rill Gully Erosion

TANEY

Number of Staff:

Board Members

LISA BERRY | TREASURER

JOHN DEES | CHAIR

WAYNE GAILEY | MEM

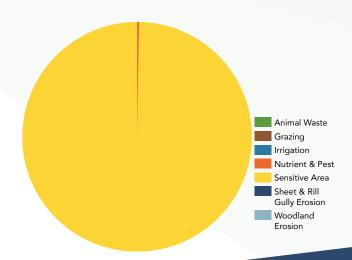
DANNY NEAL | VC

VACANT | SEC

County District Contact

P.O. Box 1707 15056 US Hwy 160 Forsyth, MO 65653 417-546-2089







TEXAS

Number of Staff: 3

Board Members

SHAWN BOOKER | VC RUSSELL GAITHER | CHAIR

ROGER HANEY | TREASURER LACEY MCNIEL | MEM

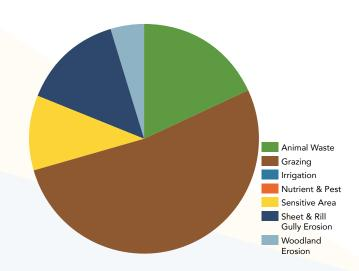
ERIC MEUSCH | SEC

Animal Waste	\$ 256,036.45
Grazing Management	\$ 737,634.59
Sensitive Areas	\$ 148,271.39
Sheet & Rill Gully Erosion	\$ 201,041.90
Woodland Erosion	\$ 63,340.84
Total Cost Share	\$ 1,406,325.17

County District Contact

6726-C S. Highway 63 Houston, MO 65483 417-967-2028





VERNON

Number of Staff: 3

Board Members

RAMON ARANCIBIA | SEC NORMAN GARTON | VC

CHRIS HENDREN | TREASURER JUSTIN OGLE | CHAIR

Grazing Management \$ 3,992.00

Sheet & Rill Gully Erosion \$ 753,257.73

Woodland Erosion \$ 2,000.00

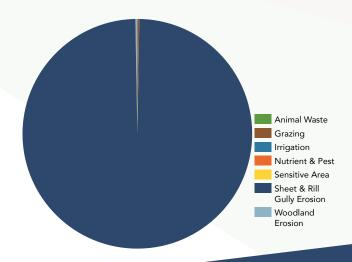
Total Cost Share \$ 759,249.73

FRANK WILSON | MEM

County District Contact

102 West Allison Nevada, MO 64772-2306 417-667-8138







WARREN

Number of Staff:

Board Members

2

LYNN BADE | TREASURER SCOTT FRANKENBERG | MEM

RUSTY LEE | SEC CHARLIE SCHROER | VC

Grazing Management \$ 6,810.00

Sensitive Areas \$ 3,969.37

Sheet & Rill Gully Erosion \$ 105,883.80

Woodland Erosion \$ 1,201.45

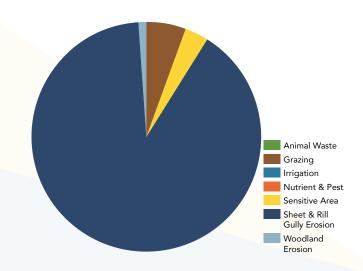
Total Cost Share \$ 117,864.62

STEVE TOMSCHIN | CHAIR

County District Contact

635 W. Booneslick Road Warrenton, MO 63383 636-456-3434





WASHINGTON

Number of Staff:

1

Board Members

RACHEL HOPKINS | SEC JAMES PHARES | TREASURER

MARTIN STRAUSER | CHAIR SHIRLEY TURNBOUGH | VC

Grazing Management \$ 26,980.36

Sensitive Areas \$ 24,861.63

Woodland Erosion \$ 6,605.84

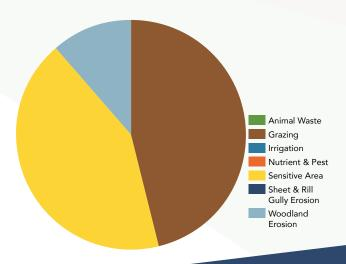
Total Cost Share \$ 58,447.83

JERRY VANCE | MEM

County District Contact

103 N. Missouri Potosi, MO 63664 573-438-9214







WAYNE

Number of Staff:

2

Board Members

CRAIG GREEN | VC JEFF HENSON | CHAIR

DENNIS HICKS | TREASURER JIMMY

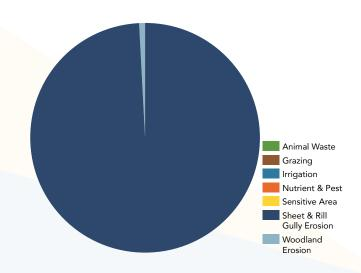
JIMMY MARLER | MEM

SCOTTY SMOTHERS | SEC

County District Contact

P.O. Box 489 107 Oak St Greenville, MO 63944 573-224-3519





Sheet & Rill Gully Erosion

Woodland Erosion

Total Cost Share

\$ 277,286.95

\$ 279,212.93

\$ 1,925.98

WEBSTER

Number of Staff:

Board Members

DOUG CRON | MEM DR JERRY FRY | 1ST VC

KEN PARSONS | 2ND VC KYLE WHITTAKER | SEC

BRIAN ZAHN | TREASURER

County District Contact

1202 Banning Street Marshfield, MO 65706 417-468-4176



 Animal Waste
 \$ 272,179.85

 Grazing Management
 \$ 69,357.17

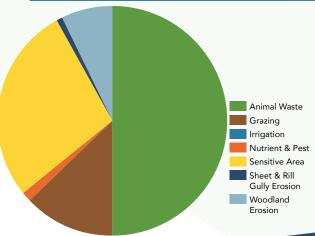
 Nutrient & Pest
 \$ 7,561.60

 Sensitive Areas
 \$ 151,213.49

 Sheet & Rill Gully Erosion
 \$ 4,557.00

 Woodland Erosion
 \$ 38,050.04

 Total Cost Share
 \$ 542,919.15





Number of Staff: 2

Sheet & Rill Gully Erosion \$ 459,250.65

Total Cost Share \$ 459,250.65

Board Members

JEFF ANDREWS | VC SHAWN DEERING | SEC

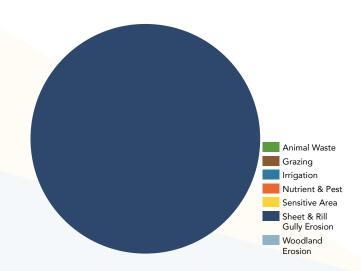
DAN FINDLEY | MEM RICHARD MULLOCK | CHAIR

GARRETT WINTHER | TREASURER

County District Contact

P O Box 189 18 W 3rd St Grant City, MO 64456 660-564-3328





WRIGHT

Number of Staff: 3

Board Members

LINDA BARR | TREASURER CHLOE COLLINS | SEC

DAVID HUTSELL | CHAIR DAN PRIDEMORE | MEM

STEVE RUMMENS | VC

County District Contact

5220 Highway 5 Suite B Hartville, MO 65667 417-741-7343



Total Cost Share	\$ 639,952.24
Woodland Erosion	\$ 34,220.43
Sheet & Rill Gully Erosion	\$ 103,570.68
Sensitive Areas	\$ 137,980.51
Nutrient & Pest	\$ 16,493.70
Grazing Management	\$ 347,686.92

